

BLUEBIRD OUTPERFORMS AND ACHIEVES RECORD, DELIVERING 110KT @ 3.5G/T AU IN Q2

Successful drilling program defines new targets at interpreted confluence of Bluebird Deeps and South Junction, including 36m @ 5.02 g/t Au

Westgold Resources Limited (**ASX: WGX - Westgold** or the **Company**) is pleased to provide this update on the operational expansion of, and related drilling, at our Bluebird underground mine at Meekatharra.

Highlights

- Expansion continues with record Q2, FY23 mine production of 110,606t at 3.47g/t Au building on the previous record of 90,588t at 3.2g/t Au in Q1, FY23.
- Outstanding drilling success to the south of current mine plan at the interpreted confluence of Bluebird Deeps and South Junction. Multiple high-grade intervals in 22BLDD253 including:
 - 8.19m at 9.01g/t Au from 372.8m
 - o 10.17m at 7.12g/t from 484.1m and
 - 36m at 5.02g/t Au from 557m (not true width)
- Drilling success to north of current mine plan defines mineralisation extensions which are actionable in the near term with best intercepts including:
 - 5.12m at 9.81g/t Au from 134.88m in 22BLDD171
 - 8.05m at 3.50g/t Au from 115m in 22BL22146
 - 2.00m at 8.97g/t Au from 117m in 22BLDD161
- Bluebird underground exploration being accelerated with a surface rig to be mobilised to site this month
 to commence testing of Bluebird Deeps and South Junction opportunities.

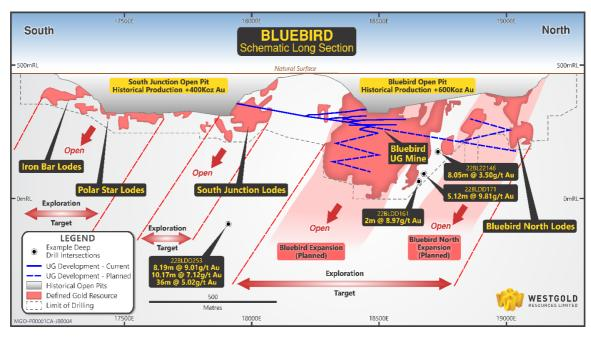


Figure 1: Bluebird Schematic Long-Section



Managing Director Wayne Bramwell commented:

"Westgold's strategy to make our key mines bigger and more profitable continues, with the expansion of the Bluebird underground mine advancing rapidly.

Our drilling programme is paying dividends with extensions to the north of the current mine plan set to immediately lift production. Enticingly, the early results from the interpreted confluence of Bluebird Deeps and South Junction gives us a glimpse of the potential scale of the greater Bluebird – South Junction complex.

Bluebird continues to grow in output and is now set to supersede Paddy's Flat as our largest producer in this part of the Murchison."

Murchison Operations – Bluebird Operational Update

Westgold's Murchison Operations incorporates four (4) underground mines and two (2) processing plants from Cue in the south to Meekatharra in the north. Westgold's Bluebird processing hub is at the northern end of this package and located approximately 15km southwest of Meekatharra (Figure 2).

The Bluebird underground mine and the Paddy's Flat underground mine are the primary ore sources feeding the 1.4-1.8Mtpa Bluebird processing plant. Open pit surface stockpiles and intermittently ore from Cue is trucked to Bluebird to maintain processing throughputs.

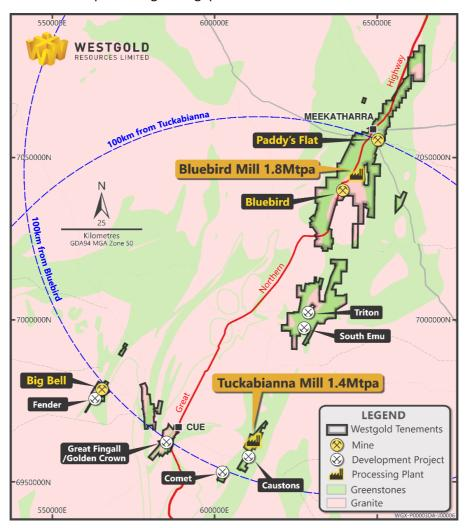


Figure 2: Westgold Murchison Operations – Asset Map



Bluebird Underground – Current Status

In late 2019, Westgold commenced exploratory underground operations at Bluebird, with a decline established in the South Junction open pit. In February 2021, Westgold took the opportunity to comprehensively drill out both the existing mine plan, and adjacent extensions to the orebody.

The subsequent restart of operations capitalised on this drill bit investment, delivering project to date production of **597,000** at **2.90g** /t Au versus an initial reserve over the same mining footprint of **149,756t** at **2.60g/t** Au.

The initial mine design of Bluebird underground was a production scale of ≈25,000tpm @ >3g/t Au. The mine rapidly achieved design production levels in 2021 with Bluebird's operating team setting production records in Q1, FY23 of 90,588t at 3.2g/t Au.

Mine production continues to grow with Q2, FY23 production reconciled at 110,606t at 3.5g/t Au.

Mine Expansion Continues

Given the material and consistent outperformance of the Bluebird mine versus Ore Reserve, the site team are actively pursuing options to expand the mine, leveraging existing infrastructure to achieve increased production rates. The next phase of expansion at Bluebird is predicated upon moving from a single decline to two dedicated declines to further expand the mine's footprint and provide simultaneous access to multiple stoping fronts on any given level.

Access is also being established to the Bluebird North lodes (Figure 1). This link drive will allow subsequent production from the Bluebird North area to be decoupled from Bluebird Main, effectively resulting in a second mine sharing the current mine's infrastructure lowering overall unit costs. Recent drilling results north of the current mine plan auger well for production contributions from the northern area of the Mineral Resource.

Drill Hole 22BLDD253 - Expands the Footprint Yet Again

With the early success of 22BLDD253 longer term drilling platforms are being designed which will enable quantification and subsequent evaluation of the South Junction orebody and the nearby Great Northern Highway deposit (Figure 3).

The Bluebird Trend from the southern end of South Junction to the northern end of Bluebird North is approximately 1,950m in extent, with the Great Northern Highway deposit \approx 870m to the east of this trend. Given its role in hosting the portal access to Bluebird, South Junction would share a large portion of the existing Bluebird infrastructure, lowering the investment hurdle.



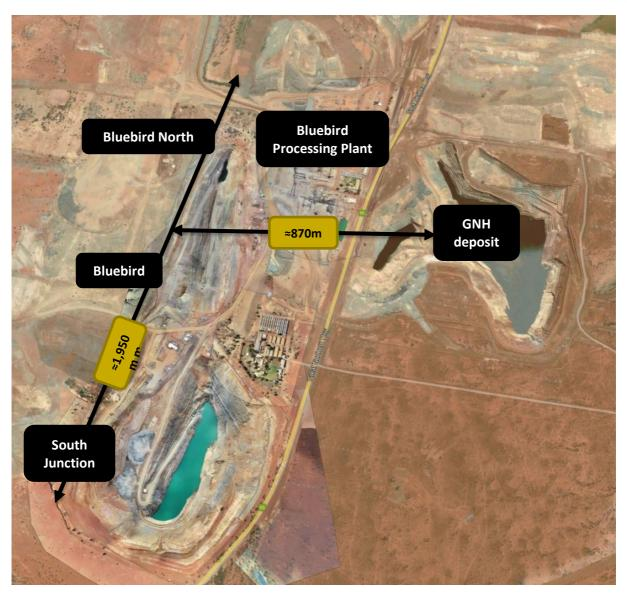


Figure 3: Bluebird surrounds indicating relative proximity of Bluebird North, South Junction and Great Northern Highway (GNH) to the current Bluebird mine

Looking Forward

The expansion of Bluebird towards 50ktpm continues in earnest.

In addition, to expedite follow-up on the opportunity outlined by 22BLDD253 (Plate 1) and to provide surety for an investment decision on South Junction, a surface rig is mobilising to site this month to undertake drill testing of this zone. Surface holes will also be drilled into Bluebird Deeps to allow for longer-term mine planning to occur. Results will be reported as they are received.

ENDS

THIS ANNOUNCEMENT IS AUTHORISED FOR RELEASE TO THE ASX BY THE BOARD.

Media and Investor Relations Enquiries

Wayne Bramwell | Managing Director Investor.Relations@westgold.com.au

+61 8 9462 3400 www.westgold.com.au






Plate 1: Diamond Drill Core from 22BLDD253 with Intervals Grades Annotated (558.64m to 572.1m)



COMPETENT PERSON STATEMENTS

EXPLORATION RESULTS AND MINERAL RESOURCES ESTIMATES

The information in this report that relates to Exploration results and Mineral Resource Estimates is compiled by Westgold technical employees and contractors under the supervision of Mr. Jake Russell B.Sc. (Hons), who is a member of the Australian Institute of Geoscientists. Mr Russell is a full-time employee of the company and has sufficient experience which is relevant to the styles of mineralisation and types of deposit under consideration and to the activities which he is undertaking to qualify as a Competent Person as defined in the 2012 Edition of the Australasian Code for Reporting of Exploration Results, Mineral Resources and Ore Reserves. Mr Russell consents to the inclusion in this report of the matters based on his information in the form and context in which it appears. Mr Russell is eligible to participate in short- and long-term incentive plans of the company.

ORE RESERVES

The information in this report that relates to Ore Reserve is based on information compiled by Mr. Leigh Devlin B.Eng. MAusIMM. Mr. Devlin has sufficient experience which is relevant to the styles of mineralisation and types of deposit under consideration and to the activities which they are undertaking to qualify as a Competent Person as defined in the 2012 Editions of the "Australasian Code for Reporting of Exploration Results, Mineral Resources and Ore Reserves (JORC 2012)". Mr. Devlin consents to the inclusion in this report of the matters based on his information in the form and context in which it appears. Mr. Devlin is a full-time senior executive of the Company and is eligible to and may participate in short-term and long-term incentive plans of the Company as disclosed in its annual reports and disclosure documents.

FORWARD LOOKING STATEMENTS

Certain statements in this report relate to the future, including forward looking statements relating to Westgold's financial position and strategy. These forward-looking statements involve known and unknown risks, uncertainties, assumptions and other important factors that could cause the actual results, performance or achievements of Westgold to be materially different from future results, performance or achievements expressed or implied by such statements. Actual events or results may differ materially from the events or results expressed or implied in any forward-looking statement and deviations are both normal and to be expected. Other than required by law, neither Westgold, their officers nor any other person gives any representation, assurance or guarantee that the occurrence of the events expressed or implied in any forward-looking statements will actually occur. You are cautioned not to place undue reliance on those statements.



APPENDIX A – BLUEBIRD DRILL INTERSECTIONS

Hole	MGA North	MGA East	RL	Intercept	From	Dip	Azi
				(Downhole)	(m)		
22BLDD146	7,044,239	641,684	214	8.05m at 3.50g/t Au	115	-15.2	27.0
				1.39m at 2.02g/t Au	167.12		
22BLDD151	7,044,236	641,684	214	2.3m at 4.87g/t Au	64.56	-44.2	77.5
				3m at 1.78g/t Au	69		
				2.2m at 9.10g/t Au	87.62		
22BLDD151	7,044,236	641,684	214	4.77m at 2.49g/t Au	108		
22BLDD161	7,044,237	641,684	214	2.1m at 1.41g/t Au	93.5	-59.2	69.4
				5.21m at 2.21g/t Au	103		
				2m at 8.97g/t Au	117		
				1m at 3.66g/t Au	146		
22BLDD171	7,044,238	641,684	214	1m at 4.03g/t Au	98	-50.7	45.6
				3m at 2.50g/t Au	124		
				5.12m at 9.81g/t Au	134.88		
22BLDD201	7,043,808	641,491	318	2m at 5.32g/t Au	150	-43.6	99.2
22BLDD205	7,043,808	641,491	318	NSI		-47.1	102.6
22BLDD207	7,043,808	641,491	318	7.5m at 5.42g/t Au	176.8	-50.4	108.2
22BLDD208	7,043,808	641,491	318	1m at 3.92g/t Au	55	-48.5	116.5
				2m at 7.08g/t Au	178		
22BLDD253	7,043,807	641,488	319	1m at 12.40g/t Au	324	128.4	-37.1
				1m at 5.99g/t Au	331		
				2.9m at 2.15g/t Au	335.1		
				2m at 9.50g/t Au	341		
				3.2m at 1.58g/t Au	355.22		
				2.82m at 8.66g/t Au	365		
				8.19m at 9.01g/t Au	372.81		
				9m at 6.77g/t Au	386		
				7.18m at 2.76g/t Au	399.82		
				8m at 4.76g/t Au	410		
				28.88m at 2.69g/t Au	431		
				10.17m at 7.12g/t Au	484.14		
				2.5m at 5.08g/t Au	504		
				18.42m at 3.08g/t Au	509.58		1
				36m at 5.02g/t Au	557		1
				2.08m at 3.18g/t Au	595.92		1
22BLDD255	7,043,807	641,489	318	2m at 2.78g/t Au	94	-38.5	140.3
	,,,,,,,,,	,		3m at 2.55g/t Au	241		1
				3.18m at 2.79g/t Au	268.67		+
				1m at 2.83g/t Au	286		+



APPENDIX B - JORC 2012 TABLE 1 - GOLD DIVISION

SECTION 1 SAMPLING TECHNIQUES AND DATA

(Criteria in this section apply to all succeeding sections.)

Criteria	JORC Code Explanation	Commentary
Drilling techniques Drill sample recovery	 Nature and quality of sampling (e.g. cut channels, random chips, or specific specialised industry standard measurement tools appropriate to the minerals under investigation, such as down hole gamma sondes, or handheld XRF instruments, etc.). These examples should not be taken as limiting the broad meaning of sampling. Include reference to measures taken to ensure sample representivity and the appropriate calibration of any measurement tools or systems used. Aspects of the determination of mineralisation that are Material to the Public Report. In cases where 'industry standard' work has been done this would be relatively simple (e.g. 'reverse circulation drilling was used to obtain 1 m samples from which 3 kg was pulverised to produce a 30 g charge for fire assay'). In other cases more explanation may be required, such as where there is coarse gold that has inherent sampling problems. Unusual commodities or mineralisation types (e.g. submarine nodules) may warrant disclosure of detailed information. Drill type (e.g. core, reverse circulation, open-hole hammer, rotary air blast, auger, Bangka, sonic, etc.) and details (e.g. core diameter, triple or standard tube, depth of diamond tails, face-sampling bit or other type, whether core is oriented and if so, by what method, etc.). Method of recording and assessing core and chip sample recoveries and results assessed. Measures taken to maximise sample recovery and ensure representative nature of the samples. Whether a relationship exists between sample recovery and grade and whether sample bias may have occurred due to preferential loss/gain of fine/coarse material. 	Diamond Drilling A significant portion of the data used in resource calculations has been gathered from diamond core. Multiple sizes have been used historically. This core is geologically logged and subsequently halved for sampling. Grade control holes may be whole-cored to streamline the core handling process if required. Face Sampling At each of the major past and current underground producers, each development face / round is horizontally chip sampled. The sampling intervals are domained by geological constraints (e.g. rock type, veining and alteration / sulphidation etc.). The majority of exposures within the orebody are sampled. Sludge Drilling Sludge drilling Sludge drilling at is performed with an underground production drill rig. It is an open hole drilling method using water as the flushing medium, with a 64mm (nominal) hole diameter. Sample intervals are ostensibly the length of the drill steel. Holes are drilled at sufficient angles to allow flushing of the hole with water following each interval to prevent contamination. Sludge drilling is not used to inform resource models. RC Drilling Drill cuttings are extracted from the RC return via cyclone. The underflow from each interval is transferred via bucket to a four-tiered riffle splitter, delivering approximately three kilograms of the recovered material into calico bags for analysis. The residual material is retained on the ground near the hole. Composite samples are obtained from the residue material for initial analysis, with the split samples remaining with the individual residual piles until required for re-split analysis or eventual disposal. RAB / Aircore Drilling Combined scoops from bucket dumps from cyclone for composite. Split samples taken from individual bucket dumps via scoop. RAB holes are not included in the resource estimate. Blast Hole Drilling Cuttings sampled via splitter tray per individual drill rod. Blast holes not included into this is
Logging	 Whether core and chip samples have been geologically and geotechnically logged to a level of detail to support appropriate Mineral Resource estimation, mining studies and metallurgical studies. Whether logging is qualitative or quantitative in nature. Core (or costean, channel, etc.) photography. The total length and percentage of the relevant intersections logged 	 assessment of sample recovery. No defined relationship exists between sample recovery and grade. Nor has sample bias due to preferential loss or gain of fine or coarse material been noted. Westgoldsurface drill-holes are all orientated and have been logged in detail for geology, veining, alteration, mineralisation and orientated structure. Westgold underground drill-holes are logged in detail for geology, veining, alteration, mineralisation and structure. Core has been logged in enough detail to allow for the relevant mineral resource estimation techniques to be employed. Surface core is photographed both wet and dry and underground core is photographed wet. All photos are stored on the Company's servers, with the photographs from each hole contained within separate folders. Development faces are mapped geologically.



Criteria	JORC Code Explanation	Cor	mmentary
		•	RC, RAB and Aircore chips are geologically logged.
		•	Sludge drilling is logged for lithology, mineralisation and vein percentage.
		•	Logging is quantitative in nature.
		•	All holes are logged completely, all faces are mapped completely.
Sub-sampling techniques	If core, whether cut or sawn and whether quarter, half or all core taken.	•	Blast holes -Sampled via splitter tray per individual drill rods.
and sample preparation	• If non-core, whether riffled, tube sampled, rotary split, etc. and whether sampled wet or dry.	•	RAB / AC chips - Combined scoops from bucket dumps from cyclone for composite. Split
	• For all sample types, the nature, quality and appropriateness of the sample preparation		samples taken from individual bucket dumps via scoop.
	technique.	•	RC - Three tier riffle splitter (approximately 5kg sample). Samples generally dry.
	 Quality control procedures adopted for all sub-sampling stages to maximise representivity of samples. 	•	Face Chips - Nominally chipped horizontally across the face from left to right, sub-set via geological features as appropriate.
	Measures taken to ensure that the sampling is representative of the in-situ material collected, including for instance results for field duplicate/second-half sampling.	•	Diamond Drilling - Half-core niche samples, sub-set via geological features as appropriate. Grade control holes may be whole-cored to streamline the core handling process if required.
	Whether sample sizes are appropriate to the grain size of the material being sampled.	•	Chips / core chips undergo total preparation.
		•	Samples undergo fine pulverisation of the entire sample by an LM5 type mill to achieve a 75µ product prior to splitting.
		•	QA/QC is currently ensured during the sub-sampling stages process via the use of the systems of an independent NATA / ISO accredited laboratory contractor. A significant portion of the historical informing data has been processed by in-house laboratories.
		•	The sample size is considered appropriate for the grain size of the material being sampled.
		•	The un-sampled half of diamond core is retained for check sampling if required. For RC chips regular field duplicates are collected and analysed for significant variance to primary results.
Quality of assay data and	The nature, quality and appropriateness of the assaying and laboratory procedures used and	•	Recent drilling was analysed by fire assay as outlined below;
laboratory tests	whether the technique is considered partial or total.		♦ A 40g sample undergoes fire assay lead collection followed by flame atomic adsorption
	• For geophysical tools, spectrometers, handheld XRF instruments, etc., the parameters used in		spectrometry.
	determining the analysis including instrument make and model, reading times, calibrations factors applied and their derivation, etc.		 The laboratory includes a minimum of 1 project standard with every 22 samples analysed.
	Nature of quality control procedures adopted (e.g. standards, blanks, duplicates, external		 Quality control is ensured via the use of standards, blanks and duplicates.
	laboratory checks) and whether acceptable levels of accuracy (i.e. lack of bias) and precision have been established.	•	No significant QA/QC issues have arisen in recent drilling results.
	ilave been established.	•	Historical drilling has used a combination of Fire Assay, Aqua Regia and PAL analysis.
		•	These assay methodologies are appropriate for the resources in question.
Verification of sampling and assaying	The verification of significant intersections by either independent or alternative company	•	No independent or alternative verifications are available.
assayıng	personnel.	•	Virtual twinned holes have been drilled in several instances across all sites with no significant
	• The use of twinned holes.		issues highlighted. Drillhole data is also routinely confirmed by development assay data in the operating environment.
	Documentation of primary data, data entry procedures, data verification, data storage (physical and electronic) protocols.		Primary data is collected utilising LogChief. The information is imported into a SQL database
	Discuss any adjustment to assay data.		server and verified.
	, ,	•	All data used in the calculation of resources and reserves are compiled in databases (underground and open pit) which are overseen and validated by senior geologists.
		•	No adjustments have been made to any assay data.



Criteria	JORC Code Explanation	Commentary
Location of data points	 Accuracy and quality of surveys used to locate drill holes (collar and down-hole surveys), trenches, mine workings and other locations used in Mineral Resource estimation. Specification of the grid system used. Quality and adequacy of topographic control. 	 All data is spatially oriented by survey controls via direct pickups by the survey department. Drillholes are all surveyed downhole, deeper holes with a Gyro tool if required, the majority with single / multishot cameras. All drilling and resource estimation is preferentially undertaken in local mine grid at the various sites. Topographic control is generated from a combination of remote sensing methods and ground-based surveys. This methodology is adequate for the resources in question.
Data spacing and distribution	 Data spacing for reporting of Exploration Results. Whether the data spacing and distribution is sufficient to establish the degree of geological and grade continuity appropriate for the Mineral Resource and Ore Reserve estimation procedure(s) and classifications applied. Whether sample compositing has been applied. 	 Data spacing is variable dependent upon the individual orebody under consideration. A lengthy history of mining has shown that this approach is appropriate for the Mineral Resource estimation process and to allow for classification of the resources as they stand. Compositing is carried out based upon the modal sample length of each individual do-main.
Orientation of data in relation to geological structure	 Whether the orientation of sampling achieves unbiased sampling of possible structures and the extent to which this is known, considering the deposit type. If the relationship between the drilling orientation and the orientation of key mineralised structures is considered to have introduced a sampling bias, this should be assessed and reported if material. 	underground infrastructure constraints / topography allows. • Development sampling is nominally undertaken normal to the various orebodies. • Where drilling angles are sub optimal the number of samples per drill hole used in the estimation has been limited to reduce any potential bias.
Sample security	The measures taken to ensure sample security.	 It is not considered that drilling orientation has introduced an appreciable sampling bias. For samples assayed at on-site laboratory facilities, samples are delivered to the facility by Company staff. Upon delivery the responsibility for sample security and storage falls to the independent third-party operators of these facilities. For samples assayed off-site, samples are delivered to a third-party transport service, who in turn relay them to the independent laboratory contractor. Samples are stored securely until they leave site.
Audits or reviews	The results of any audits or reviews of sampling techniques and data	Site generated resources and reserves and the parent geological data is routinely reviewed by the Westgold Corporate technical team.



SECTION 2 REPORTING OF EXPLORATION RESULTS

(Criteria listed in the preceding section also apply to this section.)

Criteria	JORC Code Explanation	Commentary
Mineral tenement and land tenure status	Type, reference name/number, location and ownership including agreements or materia issues with third parties such as joint ventures, partnerships, overriding royalties, native title interests, historical sites, wilderness or national park and environmental settings.	
	The security of the tenure held at the time of reporting along with any known impediments to obtaining a licence to operate in the area.	· ·
		The Fortnum Gold Project tenure is 100% owned by Westgold through subsidiary company Aragon Resources Pty. Ltd. Various Royalties apply to the package. The most pertinent being;
		♦ \$10/oz after first 50,000oz (capped at \$2M)- Perilya
		♦ State Government – 2.5% NSR
		The tenure is currently in good standing.
		There are no known issues regarding security of tenure.
		There are no known impediments to continued operation.
		 WGX operates in accordance with all environmental conditions set down as conditions for grant of the leases.
Exploration done by other	Acknowledgment and appraisal of exploration by other parties	The CMGP tenements have an exploration and production history in excess of 100 years.
parties		The FGP tenements have an exploration and production history in excess of 30 years.
		Westgold work has generally confirmed the veracity of historic exploration data.
Geology	Deposit type, geological setting and style of mineralisation.	MGO
		 MGO is located in the Achaean Murchison Province, a granite-greenstone terrane in the northwest of the Yilgarn Craton. Greenstone belts trending north-northeast are separated by granite-gneiss domes, with smaller granite plutons also present within or on the margins of the belts.
		The Paddy's Flat area is located on the western limb of a regional fold, the Polelle Syn- cline, within a sequence of mafic to ultramafic volcanics with minor interflow sediments and banded iron-formation. The sequence has also been intruded by felsic porphyry dykes prior to mineralisation. Mineralisation is located along four sub-parallel trends at Paddy's Flat which can be summarized as containing three dominant mineralisation styles:
		Sulphide replacement BIF hosted gold. Quartz vein hosted shear-related gold.
		 Quartz-carbonate-sulphide stockwork vein and alteration related gold.
		 The Yaloginda area is a gold-bearing Archaean greenstone belt situated ~15km south of Meekatharra. The deposits in the area are hosted in a strained and metamorphosed volcanic sequence that consists primarily of ultramafic and high-magnesium basalt with minor komatiite, peridotite, gabbro, tholeiitic basalt and interflow sediments. The sequence was intruded by a variety of felsic porphyry and intermediate sills and dykes. The Reedy's mining district is located approximately 15 km to the south-east to Meekatharra
		and to the south of Lake Annean. The Reedy gold deposits occur with- in a north-south trending greenstone belt, two to five kilometres wide, composed of volcano-sedimentary sequences and separated multiphase syn- and post-tectonic granitoid complexes. Structurally controlled the gold occur.
		CGO
		CGO is located in the Achaean Murchison Province, a granite-greenstone terrane in the



Criteria	JORC Code Explanation	Commentary
		northwest of the Yilgarn Craton. Greenstone belts trending north-northeast are separated bgranite-gneiss domes, with smaller granite plutons also present within or on the margins othe belts.
		 Mineralisation at Big Bell is hosted in the shear zone (Mine Sequence) and is associated with the post-peak metamorphic retrograde assemblages. Stibnite, native antimony and trace arsenopyrite are disseminated through the K-feldspar-rich lode schist. These are intergrown with pyrite and pyrrhotite and chalcopyrite. Mineralisation outside the typical Big Bell hos rocks (KPSH), for example 1,600N and Shocker, also display a very strong W-As-Sb geochemica halo.
		 Numerous gold deposits occur within the Cuddingwarra Project area, the majority of which are hosted within the central mafic-ultramafic ± felsic porphyry sequence. Within this broad framework, mineralisation is shown to be spatially controlled by competency contrasts across and flexures along, layer-parallel D2 shear zones, and is maximised when transected by corridors of northeast striking D3 faults and fractures.
		 The Great Fingall Dolerite hosts the majority gold mineralisation within the portion of the greenstone belt proximal to Cue (The Day Dawn Project Area). Unit AGF3 is the most brittle o all the five units and this characteristic is responsible for its role as the most favourable lithological host to gold mineralisation in the Greenstone Belt.
		FGP
		 The Fortnum deposits are Paleoproterozoic shear-hosted gold deposits within the Fortnum Wedge, a localised thrust duplex of Narracoota Formation within the overlying Ravelstone Formation. Both stratigraphic formations comprise part of the Bryah Basin in the Capricorn Orogen, Western Australia.
		 The Horseshoe Cassidy deposits are hosted within the Ravelstone Formation (siltstone and argillite) and Narracoota Formation (highly-altered, moderate to strongly deformed mafic to ultramafic rocks). The main zone of mineralisation is developed within a horizon of highly altered magnesian basalt. Gold mineralisation is associated with strong vein stock works tha are confined to the altered mafic. Alteration consists of two types; stockwork proximal silica carbonate-fuchsite-haematite-pyrite and distal silica-haematite-carbonate+/- chlorite.
		 The Peak Hill district represents remnants of a Proterozoic fold belt comprising highly deformed trough and shelf sediments and mafic / ultramafic volcanics, which are generally moderately metamorphosed (except for the Peak Hill MetamorphicSuite).
Drill hole Information	A summary of all information material to the understanding of the exploration results including a tabulation of the following information for all Material drill holes:	No drilling results being presented.
	easting and northing of the drill hole collar	
	 elevation or RL (Reduced Level – elevation above sea level in metres) of the drill hole collar 	
	dip and azimuth of the hole	
	down hole length and interception depth	
	♦ hole length.	
	If the exclusion of this information is justified on the basis that the information is not Material and this exclusion does not detract from the understanding of the report, the Competent Person should clearly explain why this is the case.	
Data aggregation methods	In reporting Exploration Results, weighting averaging techniques, maximum and/or minimum grade truncations (e.g. cutting of high grades) and cut-off grades are usually Material and should be stated.	No drilling results being presented.



Criteria	JORC Code Explanation	Commentary
	 Where aggregate intercepts incorporate short lengths of high-grade results and longer lengths of low grade results, the procedure used for such aggregation should be stated and some typical examples of such aggregations should be shown in detail. The assumptions used for any reporting of metal equivalent values should be clearly stated. 	
Relationship between mineralisation widths and intercept lengths	 These relationships are particularly important in the reporting of Exploration Results. If the geometry of the mineralisation with respect to the drill hole angle is known, its nature should be reported. 	
	 If it is not known and only the down hole lengths are reported, there should be a clear statement to this effect (e.g. 'down hole length, true width not known'). 	
Diagrams	Appropriate maps and sections (with scales) and tabulations of intercepts should be included for any significant discovery being reported These should include, but not be limited to a plan view of drill hole collar locations and appropriate sectional views.	Appropriate diagrams are provided in the body of the release if required.
Balanced reporting	Where comprehensive reporting of all Exploration Results is not practicable, representative reporting of both low and high grades and/or widths should be practiced to avoid misleading reporting of Exploration Results.	
Other substantive exploration data	Other exploration data, if meaningful and material, should be reported including (but not limited to): geological observations; geophysical survey results; geochemical survey results; bulk samples — size and method of treatment; metallurgical test results; bulk density, groundwater, geotechnical and rock characteristics; potential deleterious or contaminating substances.	
Further work	The nature and scale of planned further work (e.g. tests for lateral extensions or depth extensions or large-scale step-out drilling).	Ongoing surface and underground exploration activities will be undertaken to support continuing mining activities at Westgold Gold Operations.
	Diagrams clearly highlighting the areas of possible extensions, including the main geological interpretations and future drilling areas, provided this information is not commercially sensitive.	



SECTION 3 ESTIMATION AND REPORTING OF MINERAL RESOURCES

(Criteria listed in section 1, and where relevant in section 2, also apply to this section.)

Criteria	JORC Code Explanation	Commentary
Database integrity	 Measures taken to ensure that data has not been corrupted by, for example, transcription or keying errors, between its initial collection and its use for Mineral Resource estimation purposes. Data validation procedures used. 	 The database used for the estimation was extracted from the Westgold's DataShed database management system stored on a secure SQL server. As new data is acquired it passes through a validation approval system designed to pick up any significant errors before the information is loaded into the masterdatabase.
Site visits	 Comment on any site visits undertaken by the Competent Person and the outcome of those visits. If no site visits have been undertaken indicate why this is the case. 	
Geological interpretation	 Confidence in (or conversely, the uncertainty of) the geological interpretation of the mineral deposit. Nature of the data used and of any assumptions made. The effect, if any, of alternative interpretations on Mineral Resource estimation. The use of geology in guiding and controlling Mineral Resource estimation. The factors affecting continuity both of grade and geology. 	 Mining in the Murchison district has occurred since 1800's providing significant confidence in the currently geological interpretation across all projects. No alternative interpretations are currently considered viable. Geological interpretation of the deposit was carried out using a systematic approach to ensure that the resultant estimated Mineral Resource figure was both sufficiently constrained, and representative of the expected sub-surface conditions. In all aspects of resource estimation the factual and interpreted geology was used to guide the development of the interpretation. Geological matrixes were established to assist with interpretation and construction of the estimation domains. The structural regime is the dominant control on geological and grade continuity in the Murchison. Lithological factors such as rheology contrast are secondary controls on grade distribution. Low-grade stockpiles are derived from previous mining of the mineralisation styles outlined above.
Dimensions	The extent and variability of the Mineral Resource expressed as length (along strike or otherwise), plan width, and depth below surface to the upper and lower limits of the Mineral Resource. Resource.	 MGO The Paddy's Flat Trend is mineralised a strike length of >3,900m, a lateral extent of up +230m and a depth of over 500m. Bluebird is mineralised a strike length of >1,800m, a lateral extent of up +50m and a depth of over 500m. Triton – South Emu is mineralised a strike length of >1,100m, a lateral extent of several metres and a depth of over 500m. CGO The Big Bell Trend is mineralised a strike length of >3,900m, a lateral extent of up +50m and a depth of over 1,500m. Great Fingall is mineralised a strike length of >500m, a lateral extent of >600m and a depth of over 800m. Black Swan South is mineralised a strike length of >1,700m, a lateral extent of up +75m and a depth of over 300m. FGP The Yarlarweelor mineral resource extends over 1,400m in strike length, 570m in lateral extent and 190m in depth. The Tom's and Sam's mineral resource extends over 650m in strike length, 400m in lateral extent and 130m in depth.



Criteria	JORC Code Explanation	Commentary
		100m in depth.
		Low-grade stockpiles are of various dimensions.
		All modelling and estimation work undertaken by Westgold is carried out in three dimensions via Surpac Vision.
		 After validating the drillhole data to be used in the estimation, interpretation of the orebody is undertaken in sectional and / or plan view to create the outline strings which form the basis of the three-dimensional orebody wireframe. Wireframing is then carried out using a combination of automated stitching algorithms and manual triangulation to create an accurate three-dimensional representation of the sub-surface mineralised body.
		Drillhole intersections within the mineralised body are defined, these intersections are then used to flag the appropriate sections of the drillhole database tables for compositing purposes. Drillholes are subsequently composited to allow for grade estimation. In all aspects of resource estimation the factual and interpreted geology was used to guide the development of the interpretation.
		Once the sample data has been composited, a statistical analysis is undertaken to assist with determining estimation search parameters, top-cuts etc. Variographic analysis of individual domains is undertaken to assist with determining appropriate search parameters. Which are then incorporated with observed geological and geometrical features to determine the most appropriate search parameters.
		 An empty block model is then created for the area of interest. This model contains attributes set at background values for the various elements of interest as well as density, and various estimation parameters that are subsequently used to assist in resource categorisation. The block sizes used in the model will vary depending on orebody geometry, minimum mining units, estimation parameters and levels of informing data available.
		Grade estimation is then undertaken, with ordinary kriging estimation method is considered as standard, although in some circumstances where sample populations are small, or domains are unable to be accurately defined, inverse distance weighting estimation techniques will be used. Both by-product and deleterious elements are estimated at the time of primary grade estimation if required. It is assumed that by- products correlate well with gold. There are no assumptions made about the recovery of by-products.
		The resource is then depleted for mining voids and subsequently classified in line with JORC guidelines utilising a combination of various estimation derived parameters and geological / mining knowledge.
		This approach has proven to be applicable to Westgold's gold assets.
		Estimation results are routinely validated against primary input data, previous estimates and mining output.
		Good reconciliation between mine claimed figures and milled figures was routinely achieved during past production history.
Moisture	Whether the tonnages are estimated on a dry basis or with natural moisture, and the method of determination of the moisture content.	Tonnage estimates are dry tonnes.
Cut-off parameters	The basis of the adopted cut-off grade(s) or quality parameters applied.	The cut off grades used for the reporting of the Mineral Resources have been selected based on the style of mineralisation, depth from surface of the mineralisation and the most probable extraction technique.



Criteria	JORC Code Explanation	Commentary
Mining factors or assumptions	Assumptions made regarding possible mining methods, minimum mining dimensions and internal (or, if applicable, external) mining dilution. It is always necessary as part of the process of determining reasonable prospects for eventual economic extraction to consider potential mining methods, but the assumptions made regarding mining methods and parameters when estimating Mineral Resources may not always be rigorous. Where this is the case, this should be reported with an explanation of the basis of the mining assumptions made.	No mining dilution or ore loss has been modelled in the resource model or applied to the reported Mineral Resource.
Metallurgical factors or assumptions	The basis for assumptions or predictions regarding metallurgical amenability. It is always necessary as part of the process of determining reasonable prospects for eventual economic extraction to consider potential metallurgical methods, but the assumptions regarding metallurgical treatment processes and parameters made when reporting Mineral Resources may not always be rigorous. Where this is the case, this should be reported with an explanation of the basis of the metallurgical assumptions made.	Not considered for Mineral Resource. Applied during the Reserve generation process.
Environmental factors or assumptions	Assumptions made regarding possible waste and process residue disposal options. It is always necessary as part of the process of determining reasonable prospects for eventual economic extraction to consider the potential environmental impacts of the mining and processing operation. While at this stage the determination of potential environmental impacts, particularly for a greenfields project, may not always be well advanced, the status of early consideration of these potential environmental impacts should be reported. Where these aspects have not been considered this should be reported with an explanation of the environmental assumptions made.	grant of the respective leases.
Bulk density	 Whether assumed or determined. If assumed, the basis for the assumptions. If determined, the method used, whether wet or dry, the frequency of the measurements, the nature, size and representativeness of the samples. The bulk density for bulk material must have been measured by methods that adequately account for void spaces (vugs, porosity, etc.), moisture and differences between rock and alteration zones within the deposit. Discuss assumptions for bulk density estimates used in the evaluation process of the different materials. 	 rather than mineralisation dependent. A large suite of bulk density determinations have been carried out across the project areas. The bulk densities were separated into different weathering domains and lithological domains
Classification	 The basis for the classification of the Mineral Resources into varying confidence categories. Whether appropriate account has been taken of all relevant factors (i.e. relative confidence in tonnage/grade estimations, reliability of input data, confidence in continuity of geology and metal values, quality, quantity and distribution of the data). Whether the result appropriately reflects the Competent Person's view of the deposit. 	deposit
Audits or reviews	The results of any audits or reviews of Mineral Resource estimates.	 Resource estimates are peer reviewed by the Corporate technical team. No external reviews have been undertaken.
Discussion of relative accuracy / confidence	 Where appropriate a statement of the relative accuracy and confidence level in the Mineral Resource estimate using an approach or procedure deemed appropriate by the Competent Person. For example, the application of statistical or geostatistical procedures to quantify the relative accuracy of the resource within stated confidence limits, or, if such an approach is not deemed appropriate, a qualitative discussion of the factors that could affect the relative accuracy and confidence of the estimate. The statement should specify whether it relates to global or local estimates, and, if local, state the relevant tonnages, which should be relevant to technical and economic evaluation. Documentation should include assumptions made and the procedures used. These statements of relative accuracy and confidence of the estimate should be compared with production data, where available. 	a global and local scale.



SECTION 4 ESTIMATION AND REPORTING OF ORE RESERVES

(Criteria listed in section 1, and where relevant in sections 2 and 3, also apply to this section.)

Criteria	JORC Code Explanation	Commentary
Mineral Resource estimate for conversion to Ore Reserves	Description of the Mineral Resource estimate used as a basis for the conversion to an Ore Reserve.	At all Operations the Ore Reserve is based on the corresponding reported Mineral Reso estimate.
	Clear statement as to whether the Mineral Resources are reported additional to, or inclusive of, the Ore Reserves.	 Mineral Resources reported are inclusive of those Mineral Resources modified to produce the Reserve estimate.
		At all projects, all Mineral Resources that have been converted to Ore Reserve are classifie either an Indicated or Measured material.
Site visits	 Comment on any site visits undertaken by the Competent Person and the outcome of those visits. If no site visits have been undertaken indicate why this is the case. 	 Mr. Anthony Buckingham has been an employee of WGX (and its subsidiaries) for the past 10 y and has over 15 years' experience specifically in the Western Australian mining industry. Buckingham visits the mine sites on a regular basis and is one of the primary engineers involve mine planning, site infrastructure and project management.
Study status	The type and level of study undertaken to enable Mineral Resources to be converted to Ore Reserves.	 Processing at the Murchison operations has occurred continuously since 2015, with previous production occurring throughout 1800's, 1900's and 2000's.
	The Code requires that a study to at least Pre-Feasibility Study level has been undertaken to convert Mineral Resources to Ore Reserves. Such studies will have been carried out and will have determined a mine plan that is technically achievable and economically viable,	this time has ranged from open pit cutbacks, insitu surface excavations to extensional undergro
	and that material Modifying Factors have been considered	Budget level, 24 month projected, forecasts are completed on a biannual basis, validating cost physical inventory assumptions and modelling. These updated parameters are subsequently for the basis of the Ore Reserve modification and financial factors.
		Following exploration and infill drilling activity, Resource models are updated on both estimation of grade and classification. These updated Resource Models then form the foundation for Ore Reserve calculation.
Cut-off parameters	The basis of the cut-off grade(s) or quality parameters applied.	 Underground Mines - Cut off grades are used to determine the economic viability of the conver Resource. COG for underground mines incorporate OPEX development and production costs, g control, haulage, milling, administration, along with state and private royalty conditions, When individual mine has different mining methods and or various orebody style, COG calculations determined for each division. These cuts are applied to production shapes (stopes) as well as grade development. Additionally an incremental COG is applied to low grade developm whereby access to a high grade area is required. On the basis of above process, COGs for the underground mines range from 1.8g/t (sub caving), 2.4g/t for bulk style open stopes, 2.8g/t for narrow vein style / discrete mechar production fronts and 5.2g/t for man entry stoping. Open Pit Mines - The pit rim cut-off grade (COG) was determined as part of the Ore Res
		estimation. The pit rim COG accounts for grade control, haulage, milling, administration, along state and private royalty conditions. This cost profile is equated against the value of the mi block in terms of recovered metal and the expected selling price. The COG is then used to determ whether or not a mining block should be delivered to the treatment plant for processing, stock as low-grade or taken to the waste dump.
		 On the basis of above process, COGs for the open pit mines range from 0.8g/t (whereby the N local to Resources and Mill recoveries are greater than 90%) to 1.4g/t (regional pits with low recoveries).
		Stockpile COG – A marginal grade was determined for each stockpile inventory to ensure it economically viable. The COG accounts for haulage, milling, administration, along with state private royalty conditions. Each pile honoured its Mill recovery percentage.



Criteria	JORC Code Explanation	Commentary
Mining factors or assumptions	 The method and assumptions used as reported in the Pre-Feasibility or Feasibility Study to convert the Mineral Resource to an Ore Reserve (i.e. either by application of appropriate factors by optimisation or by preliminary or detailed design). The choice, nature and appropriateness of the selected mining method(s) and other mining parameters including associated design issues such as pre-strip, access, etc. The assumptions made regarding geotechnical parameters (e.g. pit slopes, stope sizes, 	All Ore Reserve inventories are based upon detailed 3-dimensional designs to ensure practical mining conditions are met. Additionally all Ore Reserve inventories are above the mine specific COG(s) as well as containing only Measured and Indicated material. Depending upon the mining method – modifying factors are used to address hydrological, geotechnical, minimum width and blasting conditions. Open Pit Methodology
	 etc.), grade control and pre-production drilling. The major assumptions made and Mineral Resource model used for pit and stope optimisation (if appropriate). 	Following consideration of the various modifying factors the following rules were applied to the reserve estimation process for the conversion of measured and indicated resource to reserve for suitable evaluation.
	 The mining dilution factors used. The mining recovery factors used. Any minimum mining widths used. The manner in which Inferred Mineral Resources are utilised in mining studies and the 	The mining shape in the reserve estimation is generated by a wireframe (geology interpretation of the ore zone) which overlays the block model. Where the wire frame cuts the primary block, sub blocks fill out the remaining space to the wire frame boundary (effectively the mining shape). It is reasonable to assume that the mining method can selectively mine to the wire frame boundary with the additional dilution provision stated below.
	sensitivity of the outcome to their inclusion. • The infrastructure requirements of the selected mining methods.	Ore Reserves are based on Pit shape designs – with appropriate modifications to the original Whittle Shell outlines to ensure compliance with practical mining parameters.
		Geotechnical parameters aligned to the Open Pit Ore Reserves are either based on observed existing pit shape specifics or domain specific expectations / assumptions. Various geotechnical reports and retrospective reconciliations were considered in the design parameters. A majority of the open pits have a final design wall angle of 39-46 degrees, which is seen as conservative.
		• Dilution of the ore through the mining process has been accounted for within the Ore Reserve quoted inventory. Various dilution ratios are used to represent the style of mineralization. Where continuous, consistent ore boundaries and grade represent the mineralised system the following factors are applied: oxide 15%, transitional 17% and fresh 19%. In circumstances where the orebody is less homogenous above the COG then the following dilution factors are applied in order to model correctly the inherent variability of extracting discrete sections of the pit floor: oxide 17%, transitional 19% and fresh 21%. To ensure clarity, the following percentages are additional ore mined in relation to excavating the wire frame boundary as identified in point 1 above, albeit at a grade of 0.0 g/t. The amount of dilution is considered appropriate based on orebody geometry, historical mining performance and the size of mining equipment to be used to extract ore.
		Expected mining recovery of the ore has been set at 93%.
		Minimum mining widths have been accounted for in the designs, with the utilisation of 40t or 90t trucking parameters depending upon the size of the pit excavation.
		No specific ground support requirements are needed outside of suitable pit slope design criteria based on specific geotechnical domains.
		 Mining sequence is included in the mine scheduling process for determining the economic evaluation and takes into account available operating time and mining equipment size and performance.
		No Inferred material is included within the open pit statement, though in various pit shapes inferred material is present. In these situations this inferred material is classified as waste.
		Underground Methodology
		All Underground Reserves are based on 3D design strings and polygon derived stope shapes following the Measured and Indicated Resource (in areas above the COG). A complete mine schedule is then derived from this design to create a LOM plan and financial analysis.



Criteria	JORC Code Explanation	Commentary
		Mining methodology is based on previous mining experience. All mining systems within the Reserve statement are standardized, mechanized Western Australian methods.
		• In large disseminated orebodies sub level caving, sub level open stoping or single level bench stoping production methodologies are used.
		• In narrow vein laminated quartz hosted domains a conservative narrow bench style mining method is used.
		• In narrow flat dipping deposits, a Flat Long Hole process is adopted (with fillets in the footwall for rill angle) and or jumbo stoping.
		• Stope shape parameters have been based on historical data (where possible) or expected stable hydraulic radius dimensions.
		Stope inventories have been determined by cutting the geological wireframe at above the area specific COG and applying mining dilution and ore loss factors. The ore loss ratio accounts for pillar locations between the stopes (not operational ore loss) whilst dilution allows for conversion of the geological wireframe into a minable shape (Planned dilution) as well as hangingwall relaxation and blasting overbreak (unplanned dilution).
		• Depending upon the style of mineralisation, sub level interval, blasthole diameters used and if secondary support is installed, total dilution ranges from 15 to 35%.
		• Minimum mining widths have been applied in the various mining methods. The only production style relevant to this constraint is 'narrow stoping' – where the minimum width is set at 1.5m in a 17.0m sub level interval.
		 Mining operational recovery for the underground mines is set at 100% due to the use of remote loading units as well as paste filling activities. Mining recovery is not inclusive of pillar loss – insitu mineralised material between adjacent stope panels.
		Stope shape dimensions vary between the various methods. Default hydraulic radii are applied to each method and are derived either from historical production or geotechnical reports / recommendations. Where no data or exposure is available conservative HR values are used based on the contact domain type.
		 Mining sequence is included in the mine scheduling process for determining the economic evaluation and takes into account available operating time and mining equipment size and performance.
Metallurgical factors or	The metallurgical process proposed and the appropriateness of that process to the style	cgo
assumptions	of mineralisation.	CGO has an existing conventional CIL processing plant.
	 Whether the metallurgical process is well-tested technology or novel in nature. The nature, amount and representativeness of metallurgical test work undertaken, the 	 The plant has a nameplate capacity of 1.4Mtpa though this can be varied between 1.2- 1.6Mtpa pending rosters and material type.
	nature of the metallurgical domaining applied and the corresponding metallurgical recovery factors applied.	
	Any assumptions or allowances made for deleterious elements.	Despite CGO having a newly commissioned processing plant (2012/13 and subsequently restarted)
	The existence of any bulk sample or pilot scale test work and the degree to which such samples are considered representative of the orebody as a whole.	in the past 2-3 decades. This long history of processing demonstrates the appropriateness of the
	For minerals that are defined by a specification, has the ore reserve estimation been based on the appropriate mineralogy to meet the specifications?	 process to the styles of mineralisation considered. No deleterious elements are considered, as a long history of processing has shown this to be not a material concern.
		For the Reserve, Plant recoveries of 80-93% have been utilised
		MGO
		 MGO has an existing conventional CIL processing plant – which has been operational in various



Criteria	JORC Code Explanation	Commentary
		periods since the late 1980's.
		• The plant has a nameplate capacity of 1.6Mtpa though this can be varied between 1.2- 1.8Mtpa pending rosters and material type.
		 Gold extraction is achieved using single stage crushing, SAG & ball milling with gravity concentration and Carbon in Leach.
		• A long history of processing through the existing facility demonstrates the appropriateness of the process to the styles of mineralisation considered.
		• No deleterious elements are considered, as a long history of processing has shown this to be not a material concern.
		• For the Reserve, Plant recoveries of 85-92% have been utilised.
		FGP
		• FGP has an existing conventional CIL processing plant – which has been operational in various periods since the late 1980's. The plant has a nameplate capacity of 1.0Mtpa though this can be varied between 0.8-1.2Mtpa pending rosters and material type.
		 An extensive database of historical CIL recoveries as well as detailed metallurgical test work is available for the various deposits, and these have been incorporated into the COG analysis and financial models.
		• For the Reserve, Plant recoveries of 93-95% have been utilised.
Environmental	The status of studies of potential environmental impacts of the mining and processing	MGO
	operation. Details of waste rock characterisation and the consideration of potential sites, status of design options considered and, where applicable, the status of approvals for process residue storage and waste dumps should be reported.	 MGO operates under and in compliance with a number of operating environmental plans, which cover its environmental impacts and outputs as well as reporting guidelines / frequencies.
		 Various Reserve inventories do not have current DMP / DWER licenses – though there are no abnormal conditions / factors associated with these assets which the competent person sees as potentially threatening to the particular project.
		• The operation is frequently inspected by the regulatory authorities of DMP and DWER with continual feedback on environmental best practice and reporting results.
		• Flood Management, Inclement Weather and Traffic Management Plans existing for the operation to minimise the risks of environmental impacts.
		• Standard Operating Procedures for the transfer of hazardous materials and restocking of Dangerous Goods existing on site to mitigate the risk of these materials entering the environment.
		CGO
		• CGO operates under and in compliance with a number of operating environmental plans, which cover its environmental impacts and outputs as well as reporting guidelines / frequencies.
		 Various Reserve inventories do not have current DMP / DWER licenses – though there are no abnormal conditions / factors associated with these assets which the competent person sees as potentially threatening to the particular project.
		• The operation is frequently inspected by the regulatory authorities of DMP and DWER with continual feedback on environmental best practice and reporting results.
		• Flood Management, Inclement Weather and Traffic Management Plans existing for the operation to minimise the risks of environmental impacts.
		• Standard Operating Procedures for the transfer of hazardous materials and restocking of Dangerous Goods existing on site to mitigate the risk of these materials entering the environment.
		FGP
		• FGP operates under and in compliance with a number of operating environmental plans, which cover its environmental impacts and outputs as well as reporting guidelines / frequencies.
		• Various Reserve inventories do not have current DMP / DWER licenses – though there are no



Criteria	JORC Code Explanation	Commentary
	·	abnormal conditions / factors associated with these assets which the competent person sees as potentially threatening to the particular project.
		The operation is frequently inspected by the regulatory authorities of DMP and DWER with continual feedback on environmental best practice and reporting results.
		• Flood Management, Inclement Weather and Traffic Management Plans existing for the operation to minimise the risks of environmental impacts.
		• Standard Operating Procedures for the transfer of hazardous materials and restocking of Dangerous Goods existing on site to mitigate the risk of these materials entering the environment.
Infrastructure	The existence of appropriate infrastructure: availability of land for plant development,	MGO
	power, water, transportation (particularly for bulk commodities), labour, accommodation; or the ease with which the infrastructure can be provided or accessed.	MGO has an operating plant and tailings storage facility, along with extensive mechanical and electrical maintenance facilities.
		The site also includes existing administration buildings as well as a 300-man accommodation camp facility.
		Power is provided by onsite diesel generation, with potable water sourced from nearby bore water (post treatment).
		Communications and roadways are existing.
		Airstrip facilities are available at the local Meekatharra airstrip (30km).
		CGO
		CGO has an operating plant and tailings storage facility, along with extensive mechanical and electrical maintenance facilities.
		The site also includes existing administration buildings as well as a 250-man accommodation camp facility.
		Power is provided by onsite diesel generation, with potable water sourced from nearby bore water (post treatment).
		Communications and roadways are existing.
		Airstrip facilities are available at the local Cue airstrip (20km).
		FGM
		• FGM has an operating plant and tailings storage facility, along with extensive mechanical and electrical maintenance facilities.
		The site also includes existing administration buildings as well as a 200-man accommodation camp facility.
		Power is provided by onsite diesel generation, with potable water sourced from nearby bore water (post treatment).
		Communications and roadways are existing.
		Airstrip facilities are available on site – though a majority of the workforce are transported via the local Meekatharra airstrip.
Costs	The derivation of, or assumptions made, regarding projected capital costs in the study.	MGO
	The methodology used to estimate operating costs.	Processing costs are based on actual cost profiles with variations existing between the various oxide
	Allowances made for the content of deleterious elements.	states.
	The source of exchange rates used in the study.	Site G&A and portioned corporate overheads are included within the analysis (based upon previous
	Derivation of transportation charges.	Budget years actuals).
	• The basis for forecasting or source of treatment and refining charges, penalties for failure to meet specification, etc.	and underground environment.
	The allowances made for royalties payable, both Government and private.	 For Open Pits where no current mining cost profiles are available for a forecasted Reserve, a historically 'validated' pit cost matrix is used – with variation allowances for density, fuel price and



Criteria	JORC Code Explanation	Commentary
		gear size.
		For the underground environment, if not site-specific mining rates are available, an appropriately selected operating mine is used for the basis of cost profiling.
		Geology and Grade Control costs are incorporated in the overall cost profile and are based upon previously reconciled Budgetary forecasts.
		Haulage costs used are either contractual rates or if in the case where a mine has none, a generic cost per tkm unit rate is utilised.
		Both state government and private royalties are incorporated into costings as appropriate.
		cgo
		Processing costs are based on actual cost profiles with variations existing between the various oxide states.
		Site G&A and portioned corporate overheads are included within the analysis (based upon previous Budget years actuals).
		Mining costs are derived primarily from the current contractor cost profiles in both the open pit and underground environment.
		For Open Pits where no current mining cost profiles are available for a forecasted Reserve, a historically 'validated' pit cost matrix is used – with variation allowances for density, fuel price and gear size.
		For the underground environment, if not site-specific mining rates are available, an appropriately selected operating mine is used for the basis of cost profiling.
		Geology and Grade Control costs are incorporated in the overall cost profile and are based upon previously reconciled Budgetary forecasts.
		Haulage costs used are either contractual rates or if in the case where a mine has none, a generic cost per tkm unit rate is utilised.
		Both state government and private royalties are incorporated into costings as appropriate.
		FGP
		Processing costs are based on actual cost profiles with variations existing between the various oxide states.
		Site G&A and portioned corporate overheads are included within the analysis (based upon previous Budget years actuals).
		Mining costs are derived primarily from the current contractor cost profiles in both the open pit and underground environment.
		For Open Pits where no current mining cost profiles are available for a forecasted Reserve, a historically 'validated' pit cost matrix is used – with variation allowances for density, fuel price and gear size.
		For the underground environment, if not site-specific mining rates are available, an appropriately selected operating mine is used for the basis of cost profiling.
		Geology and Grade Control costs are incorporated in the overall cost profile and are based upon previously reconciled Budgetary forecasts.
		Haulage costs used are either contractual rates or if in the case where a mine has none, a generic cost per tkm unit rate is utilised.
		Both state government and private royalties are incorporated into costings as appropriate.
Revenue factors	The derivation of, or assumptions made regarding revenue factors including head grade, metal or commodity price(s) exchange rates, transportation and treatment charges,	Mine Revenue, COGs, open pit optimisation and royalty costs are based on the long-term forecast of A\$2,000/oz.
	penalties, net smelter returns, etc.	No allowance is made for silver by-products.
	The derivation of assumptions made of metal or commodity price(s), for the principal	The anomalies is made for sirver by products.



Criteria	JORC Code Explanation	Commentary
	metals, minerals and co-products.	
Market assessment	 The demand, supply and stock situation for the particular commodity, consumption trends and factors likely to affect supply and demand into the future. A customer and competitor analysis along with the identification of likely market windows for the product. Price and volume forecasts and the basis for these forecasts. For industrial minerals the customer specification, testing and acceptance requirements prior to a supply contract. 	 Detailed economic studies of the gold market and future price estimates are considered by Westgold and applied in the estimation of revenue, cut-off grade analysis and future mine planning decisions. There remains strong demand and no apparent risk to the long-term demand for the gold.
Economic	 The inputs to the economic analysis to produce the net present value (NPV) in the study, the source and confidence of these economic inputs including estimated inflation, discount rate, etc. NPV ranges and sensitivity to variations in the significant assumptions and inputs. 	 Each separate mine (open pit, underground or stockpile) has been assessed on a standard operating cash generating model. Capital costs have been included thereafter to determine an economic outcome. Subsequently each Operating centre (MGO, CGO and FGP) has had a Discounted Cash Flow model constructed to further demonstrate the Reserve has a positive economic outcome. A discount rate of 8% is allied in DCF modelling. No escalation of costs and gold price is included. Sensitivity analysis of key financial and physical parameters is applied to future development projects.
Social	The status of agreements with key stakeholders and matters leading to social licence to operate.	 MGO MGO is fully permitted and a major contributor to the local and regional economy. It has no external pressures that impact its operation or which could potentially jeopardise its continuous operation. As new open pits or underground operations develop the site will require separate environmental approvals from the different regulating bodies. Where required, the operation has a Native Title and Pastoral Agreement.
		 CGO CGO is fully permitted and a major contributor to the local and regional economy. It has no external pressures that impact its operation or which could potentially jeopardise its continuous operation. As new open pits or underground operations develop the site will require separate environmental approvals from the different regulating bodies. Where required, the operation has a Native Title and Pastoral Agreement. FGP FGP is fully permitted and a major contributor to the local and regional economy. It has no external pressures that impact its operation or which could potentially jeopardise its continuous operation. As new open pits or underground operations develop the site will require separate environmental approvals from the different regulating bodies. Where required, the operation has a Native Title and Pastoral Agreement.



Criteria	JORC Code Explanation	Commentary
Other	 To the extent relevant, the impact of the following on the project and/or on the estimation and classification of the Ore Reserves: Any identified material naturally occurring risks. The status of material legal agreements and marketing arrangements. The status of governmental agreements and approvals critical to the viability of the project, such as mineral tenement status, and government and statutory approvals. There must be reasonable grounds to expect that all necessary Government approvals will be received within the timeframes anticipated in the Pre-Feasibility or Feasibility study. 	 MGO is an active mining project. CGO is an active mining project. FGP is an active mining project.
Classification	 Highlight and discuss the materiality of any unresolved matter that is dependent on a third party on which extraction of the reserve is contingent. The basis for the classification of the Ore Reserves into varying confidence categories. Whether the result appropriately reflects the Competent Person's view of the deposit. The proportion of Probable Ore Reserves that have been derived from Measured Mineral Resources (if any). 	The basis for classification of the Resource into different categories is made in accordance with the recommendations of the JORC Code 2012. Measured Resources have a high level of confidence and are generally defined in three dimensions with accurately defined or normally minoralized.
		 Some Measured Resources have been classified as Proven and some are defined as Probable Reserves based on internal judgement of the mining, geotechnical, processing and or cost profile estimates. No Indicated Resource material has been converted into Proven Reserve. The resultant Reserve classification appropriately reflects the view of the Competent Person.
Audits or reviews	The results of any audits or reviews of Ore Reserve estimates.	 Reserves inventories and the use of appropriate modifying factors are reviewed internally on an annual basis. Additionally, mine design and cost profiles are regularly reviewed by WGX operational quarterly reviews. Financial auditing processes, Dataroom reviews for asset sales / purchases and stockbroker analysis regularly 'truth test' the assumptions made on Reserve designs and assumptions.
Discussion of relative accuracy / confidence	 Where appropriate a statement of the relative accuracy and confidence level in the Ore Reserve estimate using an approach or procedure deemed appropriate by the Competent Person. For example, the application of statistical or geostatistical procedures to quantify the relative accuracy of the reserve within stated confidence limits, or, if such an approach is not deemed appropriate, a qualitative discussion of the factors which could affect the relative accuracy and confidence of the estimate. The statement should specify whether it relates to global or local estimates, and, if local, state the relevant tonnages, which should be relevant to technical and economic evaluation. Documentation should include assumptions made and the procedures used. 	 Whilst it should be acknowledged that all Ore Reserves are based primarily upon an estimate of contained insitu gold (Resource), it is the competent person's view that the consolidated Reserve inventory is highly achievable in entirety. Given the entire Ore Reserves inventory is within existing operations, with Budgetary style cost models and current contractual mining / processing consumable rates, coupled with an extensive historical knowledge / dataset of the Resources, it is the competent person's view that the significant mining modifying factors (COGs, geotechnical parameters and dilution ratio's) applied
	 Accuracy and confidence discussions should extend to specific discussions of any applied Modifying Factors that may have a material impact on Ore Reserve viability, or for which there are remaining areas of uncertainty at the current study stage. It is recognised that this may not be possible or appropriate in all circumstances. These statements of relative accuracy and confidence of the estimate should be compared with production data, where available. 	