

Quarterly Report for the period ending 30 June 2018

ASX:WGX

Gold production recovered from the issues of the previous quarter.

The sale of the South Kalgoorlie Operations (SKO) was completed at the end of the last quarter and no reference to production is made in this report. The impact of the SKO sale was reduced expected gold output by approximately 14,000 ounces. The groups major Big Bell mined inched closer to production with first ore driving still expected before the end of the calendar year.

Highlights

- Quarterly gold sales were 61,646 ounces (61,461 ounces produced). For comparison purposes would have been around the 75,000 ounces level and just below pre-SKO sale production guidance if not for the sale of the SKO.
- Quarterly cash costs of A\$1,381/oz (rolling 12 months of A\$1,273/oz).
- Group AISC of A\$1,557/oz (rolling 12 months of A\$1,463/oz).
- The Tuckabianna Plant at the CGO had its first full quarter of production on a combination of low grade historic tailings and Comet mine ores.
- The Fortnum Gold Project gold output increased a further 10% (quarter on quarter) as underground stope ore entered the feed blend.
- First underground drilling beneath the historic Fenian's mine at Paddy's Flat returned high grade results suggesting the prolific high-grade ore system continues at depth including 6.3 m @ 9.99 g/t Au.
- Closing Cash & Liquid assets were \$56.5 million at the end of the guarter.

Enquiries

Peter Cook Managing Director peter.cook@westgold.com.au Steve Norregaard Director of Operations steve.norregaard@westgold.com.au rod.corps@westgold.com.au

Rod Corps Manager – Investor Relations

Westgold Resources Limited ACN 009 260 306

t: +61 8 9462 3400 | e: reception@westgold.com.au | w: www.westgold.com.au PO Box 7068 Cloisters Square, Perth 6850 | Level 6, 197 St Georges Tce, Perth WA 6000

Executive Summary

The June 2018 quarter witnessed good progress on a number of fronts in the continued growth of the Company as the operations recovered from the unexpected events which impacted expected gold output in the previous quarter.

The CMGP (Central Murchison Gold Project) was split in two around the Bluebird processing hub (in the North) and the Tuckabianna Processing Hub (in the South) with the areas now referred to as the Meekatharra Gold Operations (MGO) in the north and the Cue Gold Operations (CGO) in the south.

The Tuckabianna process hub had its first full quarter of gold output since the completion of refurbishment and re-commissioning. Whilst planned feeds are made up of a large volume of very low grade historic tailings blended with gold output from the underground Comet mine, gold output of 8,917 ounces was achieved and the plant throughput was 204,269 tonnes (68% of planned capacity).

Open pit feeds from the Day Dawn mining centre (namely the Great Fingall and Yellow Taxi pits) will begin to add to the blended ore feeds in the ensuing quarter increasing gold output. The key mine at the CGO is the large Big Bell Underground Mine where the restart of a sub-level cave style mining operation beneath the historic workings (2.6 million ounces produced) is planned. Dewatering and rehabilitation of this large mine continued to progress during the quarter with new development expected by the end of the year as well as first ore production. The Big Bell mine will build to full production of approximately one million tonnes per annum over calendar 2019 and provide 80% of the ore feed and over 100,000 ounces per annum to CGO output in the long term (initially 10 years).

The MGO continued steadily with gold output recovering to 26,517 ounces for the quarter and increase of 16% over the previous quarter. However, ore stoping from the small Jack Ryan underground mine was behind schedule having a negative impact on the quarter. Similarly, development of the South Emu-Triton mine was behind schedule placing a larger reliance on the lower grade and lower recovery open pit feed from the Mickey Doolan mine. This had a slightly negative impact on unit costs and gold output compared to planned levels.

The FGP (Fortnum Gold Project) increased gold output by a further 10% quarter on quarter driven primarily by the first introduction of stope ore into the blend. The decline at the Starlight mine progressed by the end of the quarter such that development of the first virgin level (under old stoping) will commence in the ensuing quarter which should see grades increase. An additional portal opening from the Starlight Pit to access the sub-parallel Douglas and Trev's Lode systems was established. It is expected that these lodes will be reached late in the ensuing quarter.

The SKO (South Kalgoorlie Operations) were sold effective at the start of the quarter with the settlement complete and shares component of the sale divested during the quarter. This removed a planned 14,000 ounces of gold output from the groups quarterly output.

At the HGO (Higginsville Gold Operations), the issues with the crushing circuit and materials handling system within the crushing circuit were resolved early in the quarter and gold output increased and as a consequence unit costs lowered back to normal levels by the end of the quarter. Some toll processing obligations transferred to HGO following the sale of the SKO and was processed during the quarter. Further, the Mincor gold toll-processing agreement (approximately 0.5 million tonnes over the current year) which was previously to go through the SKO plant will now go through the HGO plant consuming 40% of the plant capacity.

The business of ACM (Australian Contract Mining) continued to consume resources and management focus as it manned up to fulfil the capacity requirements of the six underground mines and three open pits it runs internally as well as two external contracts. Significant effort went into relocation of premises and workshops as well the re-invigoration of its surface and underground drilling division.

The Company retains non-core assets in Lithium where it holds significant exploration tenure and royalties. It also continues to hold significant gold and base metal assets in the Tennant Creek and the West Arunta region including the development ready Rover 1 (copper-gold-cobalt-bismuth) deposit and the Explorer 108 (lead-zinc-silver) deposit. The Company is currently considering the divestment or spin-off of these assets as it continues the focus on its West Australian gold mines.

Group cash and net working capital (and liquid investments) at the end of the quarter was A\$56.5 million.

Gold Hedging for the Group totals 192,500 ounces at an average of A\$1,738.27/oz in approximately equal deliveries until Dec 2019. The gold prepay continues to amortize at 1,250 ounces per month and now down to 10,000 ounces amortising at A\$1,606.7/oz.

Site	LTI	LTIFR	TRIFR
Higginsville Gold Operations	0	3.3	47.6
Cue Gold Operations	1	2.8	119.4
Central Murchison Gold Project	1	5.3	118.3
Fortnum Gold Project	0	3.8	99.5
ACM – External Contracts	0	4.2	80

Safety stats for the quarter are summarised below:

Quarterly Gold Prod'n and A\$ Costs 80,000 1800 1600 70,000 1400 60,000 Qtr Prod'n Oz 1200 O 50,000 1000 Per 40,000 800 Cost 30,000 600 20,000 400 10,000 200 0 0 Sep Q 2017 Dec Q 2017 Mar Q 2018 Jun Q 2018 Gold Prod'n 66,288 68,094 58,997 61,461 Cash Cost/oz 1062 1176 1513 1381 AISC/oz 1229 1420 1705 1557 Gold Prod'n —— Cash Cost/oz -AISC/oz

Quarterly performance with YTD performance is tabulated and graphed below:

The Company acquired a 15% equity interest in Musgrave Minerals Limited (ASX:MGV) during the quarter. Musgrave is the Company's near neighbour at the CGO which has significant resources in the region.

Operations Report

Physical and financial outputs for the groups gold operations for the quarter are summarised below:

		HGO	MGO	CGO	FGP	Group Quarter	Group Rolling 12 Months
Physical Summary	Units						
UG Ore Mined	t	-	164,231	32745	77,411	274,387	1,152,420
UG Grade Mined	g/t	-	3.83	3.60	3.19	3.62	3.45
OP BCM Mined	всм	928,650	616,453	-	795,474	2,340,577	10,408,064
OP Ore Mined	t	227,095	351,000	-	106,465	684,559	2,426,546
OP Grade Mined	g/t	1.35	1.56	-	1.47	1.47	1.65
Ore Processed	t	274,198	405,269	204,269	236,740	1,120,474	4,365,068
Head Grade	g/t	1.69	2.52	1.71	1.89	2.04	2.09
Recovery	%	84.8%	82.2	79.2	93.0	84.6	86.3
Gold Produced	oz	12,637	26,517	8,917	13,390	61,461	253,210
Gold Sold	oz	12,227	27,093	8572	13,754	61,646	252,460
Achieved Gold Price	A\$/oz	1,669	1,666	1,668	1,683	1,671	1,659
Cost Summary							
Mining	A\$/oz	807	789	583	808	767	696
Processing	A\$/oz	702*	373	712	398	495	451
Admin	A\$/oz	154	158	156	199	166	157
Stockpile Adj	A\$/oz	(299)	40	(88)	49	(46)	(31)
C1 Cash Cost (produced oz)	A\$/oz	1,363	1,360	1,363	1,453	1,381	1,273
Royalties	A\$/oz	62	85	27	51	64	70
Marketing/Cost of sales	A\$/oz	2	1	1	2	2	2
Sustaining Capital		15	107	149	95	92	107
Reclamation & other adj.	A\$/oz	38	10	10	22	18	9
All-in Sustaining Costs	A\$/oz	1,479	1,563	1,550	1,623	1,557	1,463
Project Startup Capital	\$M	5.74	8.85	7.57	3.29	26.41	119.85
Explor & Hold Cost	A\$/oz	53	139	54	16	82	76

* Excludes and production from Toll Processing

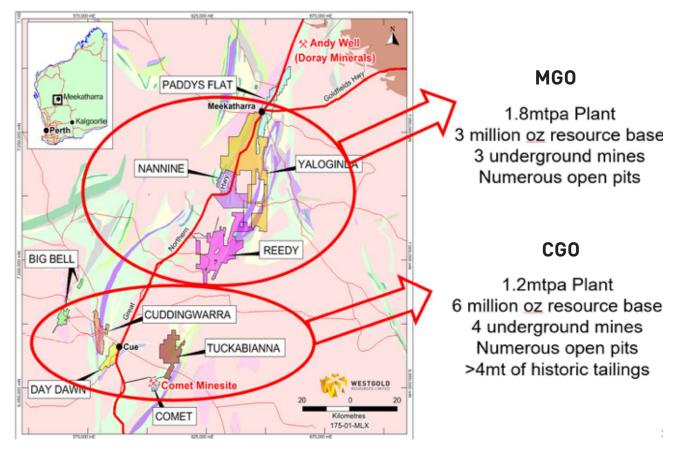
** HGO processing cost are net of toll processing credits

Note: Financials are un-audited numbers.

Central Murchison Gold Project (CMGP)

This is the first time the Company has reported its overall CMGP as two separate projects:

- 1. The Meekatharra Gold Operations ("MGO") utilising the Bluebird Plant (1.6 1.8 million tpa) as a processing hub for the ores in the northern part of the overall CMGP Project area.
- 2. The Cue Gold Operations ("CGO") utilising the Tuckabianna Plant (1.2 1.4 million tpa) as a processing hub for the ores in the southern part of the overall CMGP Project area.



Meekatharra Gold Operations (MGO)

MGO recovered from the severe flooding event of the previous quarter with both gold output and unit costs improving accordingly.

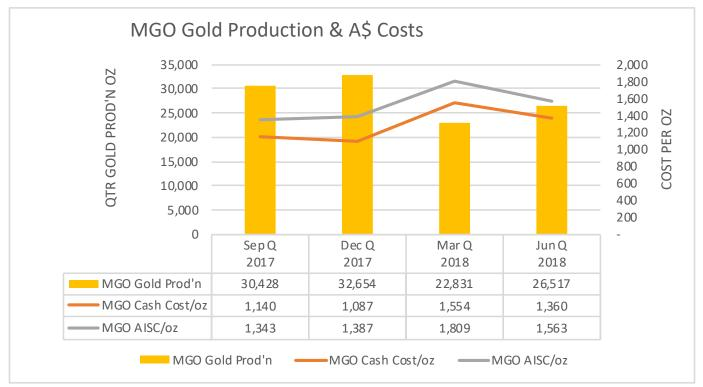
Underground Mining continued at the Paddy's Flat mine with development ore from the Jack Ryan adding a smaller component. Jack Ryan being behind schedule has delayed stoping which has impacted the overall mine output. The South Emu pit was dewatered and the portal is established and set for the commencement of development in the ensuing quarter. Underground mining from the Comet mine is now fully attributable to the CGO.

Open Pit mining continued mainly from the Mickey Doolan open pit with smaller tonnages from the small Gibraltar South pit. Mickey Doolan continues to produce at rates higher than processing and significant surface stockpile (> 250,000 tonnes) has accumulated.

Ore processing for the quarter was just over 400,000 tonnes averaging the annualised throughput at the bottom of the 1.6 -1.8 million tonne per annum range based due to the 100% hard ore feeds. The installation of secondary crushing (ordered but not yet installed) will provide for throughput expansion to the 1.8+ million tonne per annum rate. Ore feeds during the quarter were dominated by Mickey Doolan and Prohibition ore types both of which are grind sensitive and consequently have lower gold recoveries. Consequently gold recovery for the quarter average 82.2%.

Gold sales from the MGO for the quarter totalled 27,093 ounces at an average achieved price of A\$1,666 per ounce. Gold production increased by 16% over the previous quarter to 26,517 ounces taking the rolling 12-month production to 112,430 ounces.

Operating Costs C1 decreased by 14.3% from the previous quarter to A\$1,360 per ounce compared to the rolling 12-month average of A\$1,260 per ounce and AISC of A\$1,492 per ounce.



MGO Exploration & Development

Underground drilling continued at the Paddy's Flat continued to deliver excellent results increasing down dip continuity in all the Paddy's Flat Lodes. Best intercepts were:

Prohibition Lodes

- 5.5 m at 9.77 g/t Au from 190 m in 17PRDD207.
- 23.2 m at 5.40 g/t Au from 145 m in 18PRDD001.
- 14.3 m at 9.12 g/t Au from 15 m in 18PRDD026.

Vivian-Consols Lodes

- 6.3 m at 9.99 g/t Au from 327 m in 18VIDD094.
- 7.1 m at 9.54 g/t Au from 140 m in 18VIDD182.
- 3.5 m at 14.93g/t Au from 154 m in 18VIDD224.

Exploration drilling at the Golden Shamrock and Lugg's Reward Prospects at Nannine returned some encouraging shallow intercepts including:

Golden Shamrock Prospect

- 2 m at 7.81 g/t Au from 10 m in 18GORC011.
- 2 m at 9.87 g/t Au from 19 m in 18GORC014.

Lugg's Reward Prospect

- 5 m at 1.17 g/t Au from 22 m and 4 m @ 1.08g/t from 35 m in 18LRRC006.
- 2 m @ 3.30 g/t from 31 m in 18LRRC013.

Cue Gold Operations (CGO)

Following the completion of the majority of plant refurbishment and re-build work, the Tuckabianna plant was commissioned and transitioned to an operating state at the start of the quarter.

In its first full operating quarter, the plant achieved 68% of its planned capacity processing a combination of historic low-grade tailings and stocks blended with higher grade ores from the Comet mine. Minor issues with the crushing circuit and materials handling processes for historic tailings were encountered.

Gold output in the inaugural quarter of production was 8,917 ounces at a cash cost of \$1,363 per ounce reflecting the low margin on the tailings used in the blended feed in the first operating month.



Open pit mining at Day Dawn, namely the Great Fingall and Yellow Taxi open pits will commence in the ensuing quarter and begin to replace the tailings in the feeds which will see gold output increase and costs reduce. The Great Fingall pit will be mined using an in-wall ramp system which will ultimately become the main decline access for the redevelopment of the Great Fingall underground mine.

CGO will in future years be dominated by the Big Bell mine. Big Bell was a major underground sublevel cave mine which closed in 2003 (due to a sub-A\$500 gold price) after producing 2.6 million ounces of gold. Despite this substantial gold production the mine only reached a vertical depth of 540 metres. Drilling has defined the ore system to a depth of approximately 1.4 kilometres containing a total mineral estimate (refer to ASX announcement of 4 September 2018 for detail) of 1.597 million ounces (13.7 million tonnes at 3.63 g/t). The initial mine plan of Westgold starts with an ore reserve of 0.96 million ounces (10.1 million tonnes at 2.97 g/t) in the upper section of this resource which is planned to be mined at approximately 1 million tonnes per annum for a 10-year period. Consequently, the Big Bell mine will dominate (> 80%) ore feed into the Tuckabianna Plant over the long term and will add approximately 100,000 ounces per annum to gold output in its own right.

After two years of dewatering and refurbishment, re-development into the virgin ore blocks is expected to commence before year-end followed by an 18-month ramp up to full production.

CGO Exploration & Development

Minor exploration occurred at the CGO during the quarter. Resource drilling as part of mine planning for the re-start of mining at Great Fingall with results as expected. Air core exploration drilling at Cuddingwarra returned some excellent results from the infill of wide spaced anomalies. Best results were:

Great Fingall

- 5 m at 4.80 g/t Au from 10 m in GFRC030.
- 8 m at 2.87 g/t Au from 0 m in GFRC032.

Cuddingwarra

- 8 m at 1.82 g/t Au from 2 m in 18CDAC010.
- 10 m at 3.41 g/t Au from 6 m; 2 m at 7.32 g/t Au from 26 m in 18CDAC017.
- 15 m at 1.36 g/t Au from 13 m in 18CDAC134.

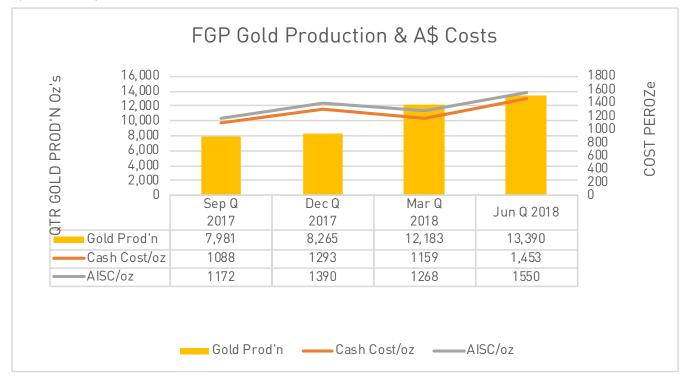
On the business development front, Westgold acquired a 15% equitable interest in CGO neighbour, Musgrave Minerals Ltd (ASX:MGV) who have a number of open pit and underground mineable resources in close proximity to the Tuckabianna Plant.

Further, Westgold signed a co-operation agreement with MGV under which the parties will look to commercialise mining of the current known deposits, leveraging off the mining skill sets and infrastructure existing at the CGO.

Fortnum Gold Project (FGP)

The FGP completed its first full year of production in the quarter with a further 10% quarter-on-quarter increase in gold output. In its first full year the FGP produced 41,820 ounces at an average C1 cost of A\$1,266 per ounce and AISC of A\$1,387 per ounce which is in line with initial feasibility plans. FGP has had four consecutive quarters of increased gold output as the project ironed out its plant commissioning issues and transitioned from a feed of all low grade stocks to the progressive replacement with open-pit ores and underground ores. The project is set up to continue its ramp up in gold output as the Starlight mine commences stoping and grade increases as the virgin lodes are accessed. For the year the plant processed just over 845,000 tonnes of ore and again steadily increased to just under 237,000 tonnes in the June quarter, placing it close to assumed nameplate capacity of one million tonnes per annum.

The FGP had quarterly gold sales of 13,754 ounces (13,390 ounces produced) at an average achieved price of A\$1,683 for the quarter. Cash operating costs (C1) for the quarter were A\$1,453/oz compared with the rolling 12-month average of A\$/1,266oz. Quarterly estimates of AISC was A\$1,623 per ounce compared with the rolling 12-month average of A\$1,397 per ounce.



Output for the quarter is shown below:

At the Starlight underground mine ore stoping of lower grade remnant areas commenced and underground mine output saw ore tonnage increase by 280% over the previous quarter and ore grade increase by 144% to be 77,411 tonnes at 3.19 g/t Au. Further increases are expected in the ensuing quarter as the mine approaches a steady state annualised production rate of approximately 400,000 tpa at 4.2g/t Au.

The open pits continue with a steady performance, however the Yarlaweelor North open pit entered fresh rock which coincided with erratic gold distribution, an unexpected lower head grade and consequently negative reconciliation.

FGP Exploration & Development

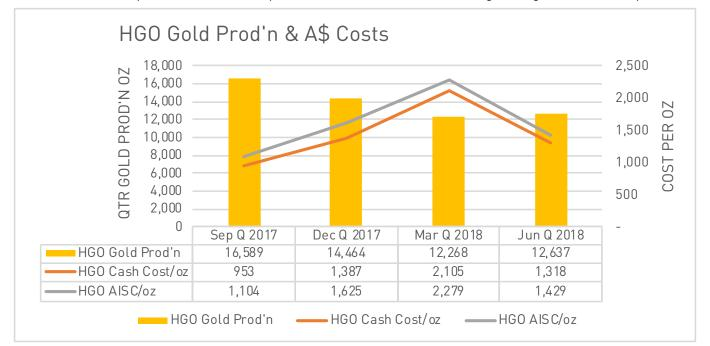
Underground resource extension drill program at Starlight continued to deliver excellent results, including:

- 5.9 m at 9.15g/t Au from 35 m in WGU0052.
- 1.7 m at 24.87g/t Au from 77 m in WGU0047.
- 2.7 m at 10.67g/t Au from 191 m in WGU022A.
- 1.4 m at 17.96 g/t Au from 68 m in WGU025.

Higginsville Gold Operations (HGO)

The issues with crushing circuit, materials handling and grade which contributed to a cost blow-out at HGO in the previous quarter was arrested early in this quarter. Output returned to planned levels and costs returned to the normal operating levels.

Gold sales for the quarter totalled 12,637 ounces at an average achieved price of A\$1,699 per ounce. Cash operating costs (C1) for the quarter were A\$1,318/oz taking the rolling 12-month average to A\$1,400 per ounce. AISC for the quarter was A\$1,429 per ounce and the 12 month rolling average was A\$1,570 per ounce.



Mining continues at Mt Henry with amendments to mine design and mining practices made to try and improve economic outputs from these harder low grade iron-formation ores. Progress was made with approvals for the mining of the Baloo deposit within the Polar Bear Group which are expected to enter the ore blend later in the year.

Following the sale of the SKO operations some toll processing commitments transferred to HGO. These include a 12-day batch completed during June 2018 and the start of a 40,000 tonne per month tolling arrangement with Mincor which will consume approximately 40% of plant capacity and make small certain profits whilst expansion considerations are resolved.

The company continues to contemplate plant a three-part upgrade to reposition the project for lower cost base with a higher gold output. These changes would see a changed circuit with a single phase of primary crushing and a SAG mill with closed circuit scats crushing replace where circuit looking to replace the existing four stage crushing circuit. In parallel, considerations to placing the expanded plant onto grid power by adding a 12 km overhead line to the regional network. In a drive to lower the ore haulage costs, a shift to rail cartage is under consideration with significant long-term benefits for the project.

HGO Exploration

Exploration works continued at the Mount Henry project where the focus this quarter was on grassroots and extensional activities around the Mount Henry and Selene deposits.

A number of geochemical anomalies were encountered suggesting significant potential to discover more of the low grade sedimentary iron formation (SIF) hosted ores. Extensional drilling continued to intersect wide zones of low grade SIF ores

Rover Project

Westgold has reviewed the Rover Project and determined it to have significant value and opportunity. Further, Westgold believes it has the opportunity with more work to ultimately turn into a significant stand-alone project. However, the project is of polymetallic nature and does not fit with its core objective of pure gold production from its current focus upon its Western Australian gold mines.

The Board of Westgold is considering the potential in-specie spin-out of this group of NT polymetallic assets into a separate listed entity to provide it with a dedicated budget for the continued exploration and development studies on a stand-alone basis.


Lithium Interests

Westgold retained significant lithium exploration rights and royalties as part of the sale of SKO. In particular these interests include two royalties over the northern extent of the Mt Marion lithium mine which is planned to be mined by Reed Industrial Minerals Pty Ltd (RIM) in the ensuing years. These are a \$2/tonne payment for all ores mined and milled as well as a 1.5% Net Sales Royalty (NSR) from any product derived and sold from a 30 hectare sub-lease area of Hampton Grant Title - Location 53.

In addition, Westgold holds exclusive rights to explore and mine lithium minerals from within the whole of Hampton Grant Title – Location 53 and Location 59 areas which surround the Mount Marion deposit of RIM. Whilst no specific Lithium exploration for Lithium has occurred on these areas, significant lithium anomalies and occurrences have been mapped on these areas.

Westgold also holds a royalty entitlement of \$2 per tonne or ore (mined and processed) and a 1.5% NSR over the Buldania Lithium discovery of Liontown Resources Ltd which is located east of Norseman on the edge of the Fraser Range mobile belt.

Westgold completed exploration on the adjoining tenure it wholly owns to the north of Buldania where initial ground traverses have discovered outcropping spodumene bearing pegmatites in several places with rock chips grading to1.26% Li (or 2.71% Li0₂). Refer to appendices for all sample results.



Again these Lithium assets are non-core to Westgold's business and the Board is also considering the appropriate route to commercialise and focus these interests.

ACM Integration

The integration of ACM into the Westgold operations continued during the quarter with the wholly owned mine contractor now operating 6 underground mines internally, two external contracts and four open pits.

Further investment into ACM occurred during the quarter to fulfil the requirements of Westgold's underground and open pit mines as well as those of the existing ACM external contracts. Significant effort was put into upgrading and expanding the drilling division for both underground and surface works.

Corporate

Westgold closed the quarter with cash, working capital and investments of A\$56.5 million.

Issued Capital

Fully paid ordinary shares on Issue as at 30 June 2018	363,109,569

Listed options (exercise price \$2.00, Expiry date 30 June 2019)	61,800,884
Unlisted employee options (various exercise prices and expiry dates)	15,000,000

Gold Hedging

Gold hedging at the end of the quarter stood at 192,500 ounces at an average price of A\$1,723 per ounce. The gold pre-pay arrangement stood at 11,250 ounces at the end of the quarter and amortises at A\$1,250 oz per month.

APPENDIX 1 – TABLES OF DRILL RESULTS MEEKATHARRA GOLD OPERATIONS

UNDERGROUND DRILLING - SIGNIFICANT DRILL RESULTS (> 5GM X METRES)

Lode	Hole	Intercept N	Intercept E	Intercept RL	Intercept (Downhole)	From (m)	Dip	Azi
Jack Ryan	18JRUGDD007	7,002,210	626,833	361	11m at 5.83g/t Au	0	-4	306
	18JRUGDD008	7,002,209	626,840	361	20m at 4.38g/t Au	0	-18	292
	18JRUGDD009	7,002,183	626,825	348	14m at 1.91g/t Au	0	16	292
	18JRUGDD012	7,002,220	626,837	345	13m at 1.79g/t Au	8	15	98
	18JRUGDD013	7,002,220	626,837	346	9.4m at 1.46g/t Au	6	13	278
	18JRUGDD018	7,002,249	626,846	345	13.3m at 3.08g/t Au	0	1	278
	18JRUGDD019	7,002,249	626,846	348	5m at 2.65g/t Au	0	54	278
	18JRUGDD020	7,002,259	626,849	345	11.25m at 4.14g/t Au	0	1	278
	18JRUGDD021	7,002,259	626,848	344	20.2m at 3.14g/t Au	0 -	-17	278
	18JRUGDD023	7,002,259	626,849	343	14.2m at 3.40g/t Au	0	-9	298
	18JRUGDD024	7,002,269	626,849	348	2.3m at 2.81g/t Au	0	49	278
	18JRUGDD025	7,002,269	626,849	344	17.68m at 3.57g/t Au	0	-21	300
	18JRUGDD026	7,002,269	626,849	345	9.5m at 4.64g/t Au	0	-1	319
	18JRUGDD059	7,002,759	626,849	343	9.8m at 1.68g/t Au	0	-25	285
					8m at 2.16g/t Au	41	-11	359
					18.81m at 1.91g/t Au	55		
					3m at 2.84g/t Au	80		
					19m at 2.67g/t Au	103		
	18JRUGDD060	7,002,330	626,875	313	4.9m at 1.91g/t Au	35	-19	358
					7.7m at 1.38g/t Au	42		
					8m at 1.31g/t Au	63		
					25m at 1.97g/t Au	101		
					10m at 2.86g/t Au	130		
					6.7m at 1.81g/t Au	143		
					19.2m at 1.95g/t Au	153		
	18JRUGDD061	7,002,330	626,875	313	31.9m at 1.94g/t Au	175	-19	349
					8m at 1.11g/t Au	29		
					12m at 1.90g/t Au	41		
					47.7m at 2.60g/t Au	69		
	18JRUGDD062	7,002,331	626,876	313	15m at 2.05g/t Au	119	-11	5
					14m at 4.69g/t Au	99		
					12m at 1.47g/t Au	118		
					6.93m at 4.13g/t Au	154		

30 June 2018 Quarterly Report - Appendices Page 14

Lode	Hole	Intercept N	Intercept E	Intercept RL	Intercept (Downhole)	From (m)	Dip	Azi
Prohibition	17PRDD207	7,056,320	649,810	257	4.6m at 2.91g/t Au	101	-65	107.5
					4.3m at 2.07g/t Au	142		
					3.9m at 1.39g/t Au	150		
					5m at 1.62g/t Au	155		
					4.5m at 3.53g/t Au	166		
					6m at 2.51g/t Au	181		
					5.5m at 9.77g/t Au	190		
					3.4m at 4.15g/t Au	197		
	18PRDD001	7,056,340	649,814	257	2.7m at 6.77g/t Au	40	-59	108.2
					2.5m at 3.84g/t Au	44		
					4.1m at 1.71g/t Au	79		
					1.5m at 5.77g/t Au	84		
					1.1m at 9.48g/t Au	95		
					2.3m at 3.44g/t Au	100		
					23.2m at 5.4g/t Au	145		
					3.8m at 3.19g/t Au	169		
					6.6m at 3.14g/t Au	174		
					6.8m at 4.05g/t Au	187		
					6.6m at 4.32g/t Au	200		
					3.8m at 1.38g/t Au	215		
					4.3m at 1.47g/t Au	223		
	18PRDD013	7,056,395	649,843	257	2.6m at 2.25g/t Au	1	-40	107.7
					2.5m at 30.3g/t Au	5		
					1.7m at 3.2g/t Au	15		
					8.1m at 6.31g/t Au	27		
					5.7m at 4.29g/t Au	39		
					10.2m at 1.52g/t Au	48		
					7.3m at 3.97g/t Au	59		
					2.5m at 5.6g/t Au	70		
					4.4m at 1.32g/t Au	84		
	18PRDD014	7,056,395	649,843	257	5.1m at 4.47g/t Au	4	-51	108.0
					3.3m at 2.34g/t Au	16		
					5m at 1.24g/t Au	20		
					8.6m at 4.55g/t Au	26		
					4.5m at 2.16g/t Au	43		

MEEKATHARRA GOLD OPERATIONS (CONTINUED)

UNDERGROUND DRILLING - SIGNIFICANT DRILL RESULTS (> 5GM X METRES)

Lode	Hole	Intercept N	Intercept E	Intercept RL	Intercept (Downhole)	From (m)	Dip	Azi
Prohibition					4.7m at 3.01g/t Au	50		
					7m at 2.48g/t Au	57		
					4m at 1.53g/t Au	66		
					3.8m at 4.62g/t Au	73		
					3.7m at 1.99g/t Au	109		
					6.2m at 2.1g/t Au	124		
					5.6m at 3.95g/t Au	134		
					11.6m at 4.95g/t Au	144		
					3.9m at 1.41g/t Au	162		
					5.4m at 1.71g/t Au	168		
					6.6m at 2.28g/t Au	189		
	18PRDD015	7,056,395	649,843	257	2.9m at 4.76g/t Au	4	-58	107.7
					7.9m at 5.58g/t Au	30		
					3m at 1.88g/t Au	49		
					5.9m at 2.23g/t Au	58		
					3.9m at 4.91g/t Au	65		
					3.9m at 1.53g/t Au	77		
					8.7m at 2.96g/t Au	81		
					2.6m at 2.83g/t Au	96		
					4.1m at 6.58g/t Au	103		
					1m at 7.24g/t Au	131		
	18PRDD021	7,056,395	649,843	257	6.4m at 5.33g/t Au	39	-65	108.0
					5m at 2.42g/t Au	51		
					5m at 1.48g/t Au	64		
					11m at 2.26g/t Au	73		
	18PRDD026	7,056,410	649,863	256	3.9m at 2.49g/t Au	0	-66	107.7
					6m at 2.64g/t Au	6		
					14.3m at 9.56g/t Au	15		
					4.6m at 5.89g/t Au	37		
					9.6m at 5.47g/t Au	45		
					2m at 4.66g/t Au	60		
	18PRDD032	7,056,443	649,888	258	5.87m at 4.86g/t Au	1	-17	108
					3.93m at 3.90g/t Au	25	-17	108

Lode	Hole	Intercept N	Intercept E	Intercept RL	Intercept (Downhole)	From (m)	Dip	Azi
Prohibition	18PRDD033	7,056,444	649,888	257	7m at 2.46g/t Au	26	-33	107.3
					8.3m at 4.25g/t Au	46		
					3.7m at 3.05g/t Au	56		
					5.8m at 7.63g/t Au	72		
					1.5m at 4.36g/t Au	80		
	18PRDD034	7,056,443	649,888	257	5.8m at 2.56g/t Au	21	-46	107.5
					2.7m at 2.27g/t Au	27		
					3.4m at 2.65g/t Au	48		
					12.3m at 2.93g/t Au	55		
					6.7m at 2.87g/t Au	67		
					4.7m at 1.66g/t Au	77		
					4m at 1.5g/t Au	86		
					1.3m at 6.85g/t Au	171		
	18PRDD036	7,056,444	649,888	257	1.2m at 4.69g/t Au	0	-61	107.9
					3m at 2.96g/t Au	31		
					2.6m at 2.03g/t Au	95		
	18PRDD037	7,056,444	649,888	257	3m at 1.82g/t Au	7	-72	107.7
					4.4m at 2.11g/t Au	27		
	18PRDD038	7,056,467	649,896	258	4.5m at 3.16g/t Au	30	-28	111.6
					7.2m at 3.58g/t Au	44		
					7.6m at 3.08g/t Au	52		
					4.7m at 2.75g/t Au	61		
	18PRDD039	7,056,467	649,896	258	4.9m at 2.18g/t Au	13	-39	110.7
					6.6m at 2.82g/t Au	44		
					6.8m at 3.76g/t Au	51		
					8.5m at 2.4g/t Au	66		
					10.3m at 3.62g/t Au	76		
	18PRDD040	7,056,466	649,896	257	4.5m at 1.79g/t Au	28	-47	109.8
					7.8m at 2.42g/t Au	43		
					11.7m at 3.7g/t Au	106		
					7m at 3.17g/t Au	119		
					3.5m at 3.76g/t Au	127		
					2.2m at 3.1g/t Au	131		
					5.6m at 5.02g/t Au	135		

MEEKATHARRA GOLD OPERATIONS (CONTINUED)

UNDERGROUND DRILLING - SIGNIFICANT DRILL RESULTS (> 5GM X METRES)

Lode	Hole	Intercept N	Intercept E	Intercept RL	Intercept (Downhole)	From (m)	Dip	Azi
Prohibition	18PRDD043	7,056,478	649,900	257	10.12m at 1.64g/t Au	1	-21	101
					7m at 5.09g/t Au	15		
					2.24m at 2.72g/t Au	28		
					12m at 2.66g/t Au	33		
					4.11m at 1.88g/t Au	54		
					2.07m at 6.25g/t Au	67		
	18PRDD045	7,056,473	649,923	258	2.55m at 2.07g/t Au	1	-34	108
					2.92m at 1.74g/t Au	6		
					14.05m at 3.38g/t Au	14		
	18PRDD046	7,056,473	649,923	257	3.1m at 1.86g/t Au	1	-51	107.2
					5.7m at 2.2g/t Au	13		
					3.9m at 3.13g/t Au	20		
					4.7m at 1.53g/t Au	29		
					17.2m at 3.98g/t Au	71		
	18PRDD047	7,056,484	649,929	257	4m at 1.64g/t Au	0	-45	108.0
					6.2m at 2.7g/t Au	9		
					6m at 2.22g/t Au	21		
	18PRDD117	7,056,095	649,990	294	3.2m at 1.72g/t Au	271	-35	269.1
Vivian Consols	18VIDD091	7,055,932	650,106	333	3.4m at 3.65g/t Au	294	-49	235.7
					1.5m at 15.92g/t Au	300		
	18VIDD093	7,055,932	650,106	333	2.4m at 3.66g/t Au	308	-54	241.9
	18VIDD094	7,055,932	650,106	333	1m at 10.24g/t Au	310	-57	236.2
					6.3m at 9.99g/t Au	327		
	18VIDD166	7,055,998	650,065	332	1m at 7.01g/t Au	124	-5	276.3
	18VIDD167	7,055,997	650,065	332	5.2m at 1.44g/t Au	138	4	264.8
	18VIDD168	7,055,997	650,065	332	5.2m at 1.18g/t Au	150	-6	259.2
	18VIDD170	7,055,998	650,065	331	4m at 1.62g/t Au	134	-18	262.0
	18VIDD178	7,055,997	650,065	333	5.2m at 6.89g/t Au	150	8	265.2
	18VIDD181	7,055,997	650,065	332	2m at 3.13g/t Au	147	-9	260.0
	18VIDD182	7,055,997	650,065	332	7.1m at 9.54g/t Au	140	-23	255.0
	18VIDD183	7,055,997	650,065	332	4.4m at 1.32g/t Au	144	-16	255.1
	18VIDD184	7,055,998	650,065	331	4.1m at 11.18g/t Au	119	-22	268.3
	18VIDD224	7,055,997	650,065	333	3.5m at 14.93g/t Au	154	11	261.6

Lode	Hole	Intercept N	Intercept E	Intercept RL	Intercept (Downhole)	From (m)	Dip	Azi
Vivian Consols	18VIDD225	7,056,092	649,993	294	1.1m at 9.8g/t Au	91	-57	135.9
					1.5m at 5.89g/t Au	106		

RESOURCE DRILLING - SIGNIFICANT DRILL RESULTS (> 5GM X METRES)

Lode	Hole	Intercept N	Intercept E	Intercept RL	Intercept (Downhole)	From (m)	Dip	Azi
Golden Shamrock	18GORC001	7,026,456	632,607	456	3m at 2.2g/t Au	3	-60	286.0
	18GORC006	7,026,442	632,655	457	2m at 6.46g/t Au	17	-60	286.0
	18GORC009	7,026,437	632,602	456	1m at 5.33g/t Au	7	-60	286.0
	18GORC010	7,026,434	632,612	456	3m at 2.1g/t Au	9	-60	286.0
	18GORC011	7,026,431	632,622	456	2m at 7.81g/t Au	10	-60	286.0
	18GORC014	7,026,423	632,651	456	2m at 9.87g/t Au	19	-60	286.0

EXPLORATION DRILLING - SIGNIFICANT DRILL RESULTS (> 5GM X METRES)

Lode	Hole	Intercept N	Intercept E	Intercept RL	Intercept (Downhole)	From (m)	Dip	Azi
Luggs Reward	18LRRC006	7,028,848	633,388	464	5m at 1.17g/t Au	22	-60	240
					4m at 1.08g/t Au	35		
	18LRRC011	7,028,888	633,464	462	1m at 6.69g/t Au	79	-55	240
	18LRRC013	7,028,842	633,461	462	2m at 3.3g/t Au	31	-60	240

CUE GOLD OPERATIONS RESOURCE DRILLING - SIGNIFICANT DRILL RESULTS (> 5GM X METRES)

Lode	Hole	Intercept N	Intercept E	Intercept RL	Intercept (Downhole)	From (m)	Dip	Azi
Great Fingall	18GFRC026	6,962,211	584,880	361	7m at 1.47g/t Au	0	-90	000
	18GFRC030	6,962,258	584,873	357	5m at 4.4g/t Au	10	-90	000
	18GFRC032	6,962,270	584,831	352	8m at 2.87g/t Au	0	-90	000
	18GFRC033	6,962,272	584,806	349	9m at 2g/t Au	7	-90	000
	18GFRC034	6,962,274	584,787	346	7m at 2.03g/t Au	9	-90	000
					4m at 2.48g/t Au	49		
	18GFRC035	6,962,273	584,764	344	4m at 2.03g/t Au	5	-90	000
					7m at 2.21g/t Au	15		
					8m at 2.33g/t Au	31		

CUE GOLD OPERATIONS (CONTINUED) EXPLORATION DRILLING - SIGNIFICANT DRILL RESULTS (> 5GM X METRES)

Lode	Hole	Intercept N	Intercept E	Intercept RL	Intercept (Downhole)	From (m)	Dip	Azi
Cuddingwarra	18CDAC010	6,973,484	580,805	418	8m at 1.82g/t Au	2	-60	270
	18CDAC017	6,973,597	580,845	418	10m at 3.41g/t Au	6	-60	270
					2m at 7.32g/t Au	26		
	18CDAC018	6,973,596	580,809	418	5m at 1.30g/t Au	42	-60	270
	18CDAC111	6,975,762	579,287	416	11m at 0.69g/t Au	29	-60	270
	18CDAC112	6,975,754	579,258	416	9m at 1.55g/t Au	5	-60	270
	18CDAC118	6,975,440	579,097	416	6m at 0.92g/t Au	21	-60	270
	18CDAC134	6,974,827	579,075	415	15m at 1.36g/t Au	13	-60	270

HIGGINSVILLE GOLD PROJECT RESOURCE DRILLING - SIGNIFICANT DRILL RESULTS (> 5GM X METRES)

Lode	Hole	Intercept N	Intercept E	Intercept RL	Intercept (Downhole)	From (m)	Dip	Azi
Mount Henry	MHRD0532	6,417,276	385,944	286	9m at 1.29g/t Au	33	-53	84
					6m at 0.95g/t Au	56		
	MHRD0563	6,417,909	385,850	312	4m at 1.44g/t Au	59	-50	90
					16m at 1.12g/t Au	69		
					7m at 1.79g/t Au	98		
	MHRD0564	6,417,935	385,854	314	2m at 1.56g/t Au	0	-50	90
					22m at 1.18g/t Au	57		
					6m at 1.09g/t Au	84		
	MHRD0565	6,417,961	385,861	317	22m at 1.4g/t Au	55	-60	90
	MHRD0566	6,417,983	385,876	320	4m at 1.51g/t Au	8	-60	90
					23m at 1.26g/t Au	34		

EXPLORATION DRILLING - SIGNIFICANT DRILL RESULTS (> 5GM X METRES)

Lode	Hole	Intercept N	Intercept E	Intercept RL	Intercept (Downhole)	From (m)	Dip	Azi
Barcelona	BRCR0020	6,494,746	380,634	309	1m at 10.46g/t Au	32	-60	268
					1m at 1.02g/t Au	39		
Dundas South	HIGA8514	6,411,440	385,240	246	10m at 59ppb Au	1	-90	360
	HIGA8516	6,411,440	385,400	246	5m at 147ppb Au	1	-90	360
	HIGA8524	6,411,440	386,040	246	16m at 78ppb Au	57	-90	360
	HIGA8525	6,411,440	386,120	246	4m at 74ppb Au	21	-90	360
	HIGA8525	6,411,440	386,120	246	16m at 42ppb Au	53	-90	360
Igloo	IGLD0016	6,490,600	400,765	260	6m at 0.88g/t Au	27	-60	180

30 June 2018 Quarterly Report - Appendices Page 20

Lode	Hole	Intercept N	Intercept E	Intercept RL	Intercept (Downhole)	From (m)	Dip	Azi
Rebel	REBR0002	6,515,434	364,577	300	4m at 1.8g/t Au	29	-61	47
	REBR0003	6,515,426	364,568	300	7m at 0.53g/t Au	5	-60	228
Selene Lake Side	HIGA8457	6,414,000	386,080	244	4m at 47ppb Au	21	-90	360
	HIGA8458	6,414,000	386,120	244	20m at 23ppb Au	9	-90	360
	HIGA8459	6,414,000	386,160	244	16m at 66ppb Au	17	-90	360
	HIGA8460	6,414,000	386,200	244	8m at 40ppb Au	37	-90	360
	HIGA8461	6,414,000	386,240	244	16m at 79ppb Au	41	-90	360
	HIGA8464	6,413,520	386,160	244	8m at 53ppb Au	41	-90	360
	HIGA8465	6,413,520	386,120	244	16m at 18ppb Au	38	-90	360
	HIGA8527	6,411,760	386,240	246	8m at 67ppb Au	61	-90	360
	HIGA8528	6,411,760	386,120	246	7m at 93ppb Au	61	-90	360
	HIGA8529	6,411,760	386,040	246	40m at 47ppb Au	45	-90	360
	HIGA8530	6,411,760	385,960	246	24m at 88ppb Au	33	-90	360
	HIGA8532	6,411,760	385,880	246	31m at 553ppb Au	17	-90	360
	HIGA8533	6,411,760	385,840	246	8m at 25ppb Au	13	-90	360
	HIGA8537	6,411,760	385,680	246	9m at 56ppb Au	1	-90	360
	HIGA8538	6,411,760	385,640	246	2m at 254ppb Au	1	-90	360
	HIGA8542	6,411,920	385,640	246	5m at 43ppb Au	1	-90	360
	HIGA8548	6,411,920	385,880	246	4m at 47ppb Au	19	-90	360
	HIGA8549	6,411,920	385,920	246	12m at 30ppb Au	17	-90	360
	HIGA8550	6,411,920	385,960	246	20m at 86ppb Au	16	-90	360
	HIGA8551	6,411,920	386,000	246	12m at 24ppb Au	28	-90	360
	HIGA8554	6,411,920	386,240	246	8m at 47ppb Au	60	-90	360
	HIGA8555	6,412,240	386,240	246	14m at 136ppb Au	52	-90	360
	HIGA8556	6,412,240	386,120	246	24m at 97ppb Au	36	-90	360
	HIGA8557	6,412,240	386,000	246	16m at 189ppb Au	12	-90	360
	HIGA8560	6,412,240	385,840	246	3m at 231ppb Au	5	-90	360
	HIGA8563	6,412,400	385,765	246	11m at 135ppb Au	0	-90	360
	HIGA8565	6,412,400	385,840	246	6m at 162ppb Au	8	-90	360
	HIGA8566	6,412,400	385,880	246	9m at 40ppb Au	8	-90	360
	HIGA8567	6,412,400	385,920	246	3m at 92ppb Au	16	-90	360
	HIGA8568	6,412,400	386,000	246	8m at 39ppb Au	16	-90	360
	HIGA8569	6,412,400	386,080	246	28m at 457ppb Au	20	-90	360
	HIGA8570	6,412,720	386,120	246	12m at 130ppb Au	20	-90	360

HIGGINSVILLE GOLD OPERATIONS (CONTINUED) EXPLORATION DRILLING - SIGNIFICANT DRILL RESULTS (> 5GM X METRES)

Lode	Hole	Intercept N	Intercept E	Intercept RL	Intercept (Downhole)	From (m)	Dip	Azi
Selene Lake Side	HIGA8571	6,412,720	386,040	246	12m at 21ppb Au	5	-90	360
	HIGA8579	6,412,880	385,840	246	4m at 74ppb Au	1	-90	360
	HIGA8584	6,412,880	386,120	246	4m at 76ppb Au	24	-90	360
	HIGA8585	6,413,200	386,240	246	12m at 499ppb Au	41	-90	360
	HIGA8586	6,413,200	386,120	246	36m at 515ppb Au	31	-90	360
	HIGA8587	6,413,200	386,040	246	32m at 528ppb Au	12	-90	360
	HIGA8592	6,413,200	385,800	246	1m at 120ppb Au	1	-90	360
	HIGA8595	6,413,200	385,680	246	5m at 590ppb Au	1	-90	360
	HIGA8596	6,413,200	385,640	246	1m at 105ppb Au	0	-90	360
	HIGA8597	6,413,360	385,680	246	6m at 90ppb Au	0	-90	360
	HIGA8598	6,413,360	385,720	246	8m at 343ppb Au	0	-90	360
	HIGA8599	6,413,360	385,760	246	4m at 65ppb Au	5	-90	360
	HIGA8600	6,413,360	385,800	246	12m at 129ppb Au	6	-90	360
	HIGA8603	6,413,360	385,920	246	8m at 594ppb Au	18	-90	360
	HIGA8605	6,413,360	386,040	246	18m at 64ppb Au	28	-90	360
	HIGA8606	6,413,360	386,120	246	16m at 102ppb Au	34	-90	360
	HIGA8607	6,413,680	386,240	246	12m at 36ppb Au	36	-90	360
	HIGA8608	6,413,680	386,040	246	5m at 43ppb Au	18	-90	360
	HIGA8613	6,413,680	385,680	246	1m at 262ppb Au	0	-90	360
	HIGA8616	6,413,840	385,840	246	6m at 99ppb Au	1	-90	360
	HIGA8622	6,413,840	386,080	246	4m at 73ppb Au	21	-90	360

FORTNUM GOLD PROJECT UNDERGROUND EXPLORATION DRILLING - SIGNIFICANT DRILL RESULTS (> 5GM X METRES)

Lode	Hole	Intercept N	Intercept E	Intercept RL	Intercept (Downhole)	From (m)	Dip	Azi
Moonlight	WGU0050	7,198,766	636,837	278	2.2m at 11.22g/t Au	12	28	96
	WGU0051	7,198,766	636,837	278	2.1m at 3.53g/t Au	12	25	112
					4.2m at 2.28g/t Au	32		
	WGU0052	7,198,765	636,837	278	3.9m at 9.15g/t Au	35	19	132
	WGU0056	7,198,741	636,831	250	4.9m at 1.7g/t Au	12	29	54
					1.2m at 4.77g/t Au	23		
					2.4m at 5.42g/t Au	55		
					1.8m at 4.78g/t Au	47		

Lode	Hole	Intercept N	Intercept E	Intercept RL	Intercept (Downhole)	From (m)	Dip	Azi
Nightfall	WGU0047	7,198,903	636,782	314	2.2m at 3.81g/t Au	6	-13	230
					1.7m at 24.87g/t Au	77		
Starlight	WGU0018	7,198,704	636,830	280	3.2m at 2.98g/t Au	127	-31	241
	WGU0020A	7,198,703	636,830	280	2.7m at 10.67g/t Au	191	-32	231
	WGU0025	7,198,798	636,717	265	1.4m at 17.96g/t Au	68	-6	16
	WGU0027	7,198,798	636,717	265	1.9m at 2.68g/t Au	37	-8	295
					2m at 4.42g/t Au	43		
	WGU0038	7,198,795	636,711	264	1.1m at 8.11g/t Au	109	-28	274
	WGU0044A	7,198,794	636,713	264	0.9m at 3.48g/t Au	94	-39	240
					0.7m at 16.45g/t Au	152		
	WGU0030	7,198,798	636,717	265	3.6m at 3.42g/t Au	35	-19	28
	WGU0031	7,198,797	636,717	265	0.7m at 8.96g/t Au	43	-23	38
	WGU0033	7,198,796	636,718	264	12.5m at 3.28g/t Au	52	-31	74
					2.3m at 3.28g/t Au	75		
	WGU0034	7,198,795	636,712	265	2.9m at 20.28g/t Au	90	-13	263
	WGU0043	7,198,794	636,713	264	3m at 22.84g/t Au	122	-37	248

NOTES ON DRILLING RESULTS

MEEKATHARRA GOLD OPERATIONS

- Coordinates are collar.
- Grid is MGA 1994 Zone 50.
- Significant = >5g/m for resources and grade control >2g/m for exploration.

CUE GOLD OPERATIONS

- Coordinates are collar.
- Grid is MGA 1994 Zone 50.
- Significant = >5g/m for resources and grade control >2g/m for exploration.

HIGGINSVILLE GOLD OPERATIONS

- Coordinates are collar.
- Grid is MGA 1994 Zone 51 except for Mount Henry where it is "Mount Henry Mine Grid"
- Significant = >5g/m, 2g/m for exploration work or 200ppbm for first-pass exploration.

FORTNUM GOLD PROJECT

- Coordinates are collar.
- Grid is MGA 1994 Zone 50.
- Significant = >5g/m for resources and grade control >2g/m for exploration.

COMPLIANCE STATEMENTS

Exploration Targets, Exploration Results and Mineral Resources

The information in this report that relates to Exploration Targets, Exploration Results and Mineral Resources is compiled by Westgold technical employees and contractors under the supervision of Mr. Jake Russell B.Sc. (Hons), who is a member of the Australian Institute of Geoscientists. Mr Russell is a full time employee to the company, and has sufficient experience which is relevant to the styles of mineralisation and types of deposit under consideration and to the activities which he is undertaking to qualify as a Competent Person as defined in the 2012 Edition of the Australasian Code for Reporting of Exploration Results, Mineral Resources and Ore Reserves. Mr Russell consents to the inclusion in this report of the matters based on his information in the form and context in which it appears. Mr Russell is eligible to participate in short and long term incentive plans of the company.

Mineral Resources and Ore Reserves

The information is extracted from the reports entitled '2017 Annual Update of Mineral Resources & Ore Reserves' created by Westgold on 4 September 2017 and 'Revised Development Plan at CMGP' created by Westgold on 8 December 2017 and are available to view on Westgold's website (www.westgold.com.au) and the ASX (www.asx.com.au). The company confirms that it is not aware of any new information or data that materially affects the information included in the original market announcements and, in the case of estimates of Mineral Resources or Ore Reserves, that all material assumptions and technical parameters underpinning the estimates in the relevant market announcements continue to apply and have not materially changed. The company confirms that the form and context in which the Competent Person's findings are presented have not been materially modified from the original market announcements.

Forward Looking Statements

Certain statements in this report relate to the future, including forward looking statements relating to Westgold's financial position and strategy. These forward looking statements involve known and unknown risks, uncertainties, assumptions and other important factors that could cause the actual results, performance or achievements of Westgold to be materially different from future results, performance or achievements expressed or implied by such statements. Actual events or results may differ materially from the events or results expressed or implied in any forward looking statement and deviations are both normal and to be expected. Other than required by law, neither Westgoldd, their officers nor any other person gives any representation, assurance or guarantee that the occurrence of the events expressed or implied in any forward looking statements will actually occur. You are cautioned not to place undue reliance on those statements.

JORC 2012 TABLE 1 - SECTION 1 SAMPLING TECHNIQUES AND DATA

(Criteria in this section apply to all succeeding sections.)

Criteria	JORC Code Explanation	Commentary
Sampling techniques	 Nature and quality of sampling (eg cut channels, random chips, or specific specialised industry standard measurement tools appropriate to the minerals under investigation, such as down hole gamma sondes, or handheld XRF instruments, etc). These examples should not be taken as limiting the broad meaning of sampling. Include reference to measures taken to ensure sample representivity and the appropriate calibration of any measurement tools or systems used. Aspects of the determination of mineralisation that are Material to the Public Report. In cases where 'industry standard' work has been done this would be relatively simple (eg 'reverse circulation drilling was used to obtain 1 m samples from which 3 kg was pulverised to produce a 30 g charge for fire assay'). In other cases more explanation may be required, such as where there is coarse gold that has inherent sampling problems. Unusual commodities or mineralisation types (eg submarine nodules) may warrant disclosure of detailed information. 	 HGO Diamond Drilling The bulk of the data used in resource calculations at Trident has been gathered from diamond core. Four types of diamond core sample have been historically collected. The predominant sample method is half-core NQ2 diamond with half-core LTK60 diamond, Whole core LTK48 diamond and whole core BQ also used. This core is logged and sampled to geologically relevant intervals. The bulk of the data used in resource calculations at Chalice has been gathered from diamond core. The predominant drilling and sample type is half core NQ2 diamond. Occasionally whole core has been sampled to streamline the core handling process. Historically half and whole core LTK60 and half core HQ diamond have been used. This core is logged and sampled to geologically relevant intervals. Face Sampling Each development face / round is chip sampled at both Trident and Chalice. One or two channels are taken per face perpendicular to the mineralisation. The sampling intervals are domained by geological constraints (e.g. rock type, veining and alteration / sulphidation etc.) with an effort made to ensure each 3kg sample is representative of the interval being extracted. Samples are taken in a range from 0.1 m up to 1.2 m in waste / mullock. All exposures within the orebody are sampled.
Drilling techniques Drill sample recovery	 Drill type (eg core, reverse circulation, open-hole hammer, rotary air blast, auger, Bangka, sonic, etc) and details (eg core diameter, triple or standard tube, depth of diamond tails, face-sampling bit or other type, whether core is oriented and if so, by what method, etc). Method of recording and assessing core and chip sample recoveries and results assessed. Measures taken to maximise sample recovery and ensure representative nature of the samples. Whether a relationship exists between sample recovery and grade and whether sample bias may have occurred due to preferential loss/gain of fine/ coarse material. 	 For Fairplay, Vine, Lake Cowan, Two Boys, Mousehollow, Pioneer and Eundynie the bulk of the data used in the resource estimate is sourced from RC drilling. Minor RC drilling is also utilised at Trident, Musket, Chalice and the Palaeochannels (Wills, Pluto, Mitchell 3 and 4). Drill cuttings are extracted from the RC return via cyclone. The underflow from each 1 m interval is transferred via bucket to a four tiered riffle splitter, delivering approximately three kilograms of the recovered material into calico bags for analysis. The residual material is retained on the ground near the hole. Samples too wet to be split through the riffle splitter are taken as grabs and are recorded as such. RAB / Air Core Drilling Drill cuttings are extracted from the RAB and Aircore return via cyclone. 4m Composite samples are

Criteria	JORC Code Explanation	Com	mentary
			СМБР
		•	Diamond Drilling
			A significant portion of the data used in resource calculations at the CMGP has been gathered from diamond core. Multiple sizes have been used historically. This core is geologically logged and subsequently halved for sampling. Grade control holes may be whole-cored to streamline the core handling process if required.
		•	Face Sampling
			At each of the major past and current underground producers at the CMGP, each development face / round is horizontally chip sampled. The sampling intervals are domained by geological constraints (e.g. rock type, veining and alteration / sulphidation etc.). The majority of exposures within the orebody are sampled.
		•	Sludge Drilling
			Sludge drilling at the CMGP was / is performed with an underground production drill rig. It is an open hole drilling method using water as the flushing medium, with a 64mm (nominal) hole diameter. Sample intervals are ostensibly the length of the drill steel. Holes are drilled at sufficient angles to allow flushing of the hole with water following each interval to prevent contamination. Sludge drilling is not used to inform resource models.
		•	RC Drilling
			Drill cuttings are extracted from the RC return via cyclone. The underflow from each interval is transferred via bucket to a four tiered riffle splitter, delivering approximately three kilograms of the recovered material into calico bags for analysis. The residual material is retained on the ground near the hole. Composite samples are obtained from the residue material for initial analysis, with the split samples remaining with the individual residual piles until required for re-split analysis or eventual disposal.
		•	RAB / Aircore Drilling
			Combined scoops from bucket dumps from cyclone for composite. Split samples taken from individual bucket dumps via scoop. RAB holes are not included in the resource estimate.
		•	Blast Hole Drilling
			Cuttings sampled via splitter tray per individual drill rod. Blast holes not included in the resource estimate.
			All geology input is logged and validated by the relevant area geologists, incorporated into this is assessment of sample recovery. No defined relationship exists between sample recovery and grade. Nor has sample bias due to preferential loss or gain of fine or coarse material been noted.

Criteria	JORC Code Explanation	Commentary
		FGP
		• Historic reverse circulation drilling was used to collect samples at 1m intervals with sample quality, recovery and moisture recorded on logging sheets. Bulk samples were composited to 4-5m samples by PVC spear. These composites were dried, crushed and split to produce a 30g charge for aqua regia digest at the Fortnum site laboratory.
		 For Westgold RC Drilling drill cuttings are extracted from the RC return via cyclone. The underflow from each interval is transferred via bucket to a four tiered riffle splitter, delivering approximately three kilograms of the recovered material into calico bags for analysis. The residual material is retained on the ground near the hole. Composite samples are obtained from the residue material for initial analysis, with the split samples remaining with the individual residual piles until required for re-split analysis or eventual disposal.
		• In the case of grade control drilling, 1m intervals were split at the rig via a 3-tier splitter box below the cyclone and collected in calico bags with bulk samples collected into large plastic bags. These 1m splits were dried, pulverised and split to produce a 50g charge for fire assay at an offsite laboratory.
		 Where composite intervals returned results >0.15g/t Au, the original bulk samples were split by 3-tier riffle splitter to approximately 3-4kg. The whole sample was dried, pulverised and split to produce a 50g charge for fire assay at an offsite laboratory.
		• Historic diamond drilling sampled according to mineralisation and lithology resulting in samples of 10cm to 1.5m. Half core pulverised and split to produce a 50g charge for fire assay at an offsite laboratory.
Logging	• Whether core and chip samples have been geologically and geotechnically logged to a level of detail to support appropriate Mineral Resource estimation, mining studies and metallurgical studies.	• Westgold surface drill-holes are all orientated and have been logged in detail for geology, veining, alteration, mineralisation and orientated structure. Westgold underground drill-holes are logged in detail for geology, veining, alteration, mineralisation and structure. Core has been logged in enough detail to allow for the relevant mineral resource estimation techniques to be employed.
	 Whether logging is qualitative or quantitative in nature. Core (or costean, channel, etc) photography. The total length and percentage of the relevant 	• Surface core is photographed both wet and dry and underground core is photographed wet. All photos are stored on the companies servers, with the photographs from each hole contained within separate folders.
	intersections logged	Development faces are mapped geologically.
		RC, RAB and Aircore chips are geologically logged.
		• Sludge drilling is logged for lithology, mineralisation and vein percentage.
		Logging is quantitative in nature.
		All holes are logged completely, all faces are mapped completely.

Criteria	JORC Code Explanation	Commentary
Sub-sampling techniques and sample preparation	 If core, whether cut or sawn and whether quarter, half or all core taken. If non-core, whether riffled, tube sampled, rotary split, etc and whether sampled wet or dry. 	 HGO NQ2 and LTK60 diameter core is sawn half core using a diamond-blade saw, with one half of the core consistently taken for analysis. LTK48 and BQ are whole core sampled. Sludge samples are dried then riffle split.
	 For all sample types, the nature, quality and appropriateness of the sample preparation technique. Quality control procedures adopted for all subsampling stages to maximise representivity of samples. 	
	 Measures taken to ensure that the sampling is representative of the in situ material collected, including for instance results for field duplicate/ second-half sampling. Whether sample sizes are appropriate to the grain size of the material being sampled. 	 Where fire assay has been used the entire half core sample (3-3.5 kg) is crushed and pulverised (single stage mix and grind using LM5 mills) to a target of 85-90% passing 75µm in size. A 200g subsample is then separated out for analysis. Core and underground face samples are taken to geologically relevant boundaries to ensure each sample is representative of a geological domain. Sludge samples are taken to nominal sample lengths. The sample size is considered appropriate for the grain size of the material being sampled.
		 For RC, RAB and Aircore chips regular field duplicates are collected and analysed for significant variance to primary results. RAB and Aircore sub-samples are collected through spear sampling.

Criteria	JORC Code Explanation	Commentary
		СМБР
		• Blast holes -Sampled via splitter tray per individual drill rods.
		• RAB / AC chips - Combined scoops from bucket dumps from cyclone for composite. Split samples taken from individual bucket dumps via scoop.
		• RC - Three tier riffle splitter (approximately 5kg sample). Samples generally dry.
		• Face Chips - Nominally chipped horizontally across the face from left to right, sub-set via geological features as appropriate.
		• Diamond Drilling - Half-core niche samples, sub-set via geological features as appropriate. Grade control holes may be whole-cored to streamline the core handling process if required.
		Chips / core chips undergo total preparation.
		• Samples undergo fine pulverisation of the entire sample by an LM5 type mill to achieve a 75µ product prior to splitting.
		• QA/QC is currently ensured during the sub-sampling stages process via the use of the systems of an independent NATA / ISO accredited laboratory contractor. A significant portion of the historical informing data has been processed by in-house laboratories.
		• The sample size is considered appropriate for the grain size of the material being sampled.
		• The un-sampled half of diamond core is retained for check sampling if required. For RC chips regular field duplicates are collected and analysed for significant variance to primary results. FGP
		• Diamond core samples to be analysed were taken as half core. Sample mark-up was controlled by geological domaining represented by alteration, mineralisation and lithology.
		• Reverse circulation samples were split from dry, 1m bulk sample via a 3-tier riffle splitter. Field duplicates were inserted at a ratio of 1:20, analysis of primary vs duplicate samples indicate sampling is representative of the insitu material.
		• Standard material was documented as being inserted at a ratio of 1:100 for both RC and diamond drilling.
		• Detailed discussion of sampling techniques and Quality Control are documented in publicly available exploration technical reports compiled by prior owners (Homestake, Perilya, Gleneagle, RNI).

Criteria	JORC Code Explanation	Commentary
Quality of assay data and laboratory tests	 The nature, quality and appropriateness of the assaying and laboratory procedures used and whether the technique is considered partial or total. For geophysical tools, spectrometers, handheld XRF instruments, etc, the parameters used in determining the analysis including instrument make and model, reading times, calibrations factors applied and their derivation, etc. Nature of quality control procedures adopted (eg standards, blanks, duplicates, external laboratory checks) and whether acceptable levels of accuracy (ie lack of bias) and precision have been established. 	• At the Intertek on-site facility, analysis is performed using a 500g PAL method. The accurately weighed sub-sample is further processed utilising a PAL1000B to grind the sample to a nominal 90% passing 75µm particle size, whilst simultaneously extracting any cyanide amenable gold liberated into a Leachwell liquor. The resulting liquor is then analysed for gold content by organic extraction with flame AAS finish, with an overall method detection limit of 0.01ppm Au content in the original
		 CMGP Recent drilling was analysed by fire assay as outlined below; A 50g sample undergoes fire assay lead collection followed by flame atomic adsorption spectrometry. The laboratory includes a minimum of 1 project standard with every 22 samples analysed. Quality control is ensured via the use of standards, blanks and duplicates. No significant QA/QC issues have arisen in recent drilling results. Historical drilling has used a combination of Fire Assay, Aqua Regia and PAL analysis. These assay methodologies are appropriate for the resources in question. FGP Historic assaying of RC and core was done by 50g charge fire assay with Atomic Absorption Spectrometry finish at Analabs. The method is standard for gold analysis and is considered appropriate in this case. No Laboratory Certificates are available for historic assay results pre 2008 however, evaluation of the database identified the following; Standards are inserted at a ratio of 1:100, Assay repeats inserted at a ratio of 1 in 20. QA/QC analysis of this historic data indicates the levels of accuracy and precision are acceptable. Assay of recent [post 2012] sampling was done by 40g charge fire assay with Inductively Coupled Plasma – Optical Emission Spectroscopy finish at Bureau Veritas (Ultratrace), Perth. The method is standard for gold analysis and is considered appropriate in this case. Laboratory Certificates are available for the assay results and the following QA/QC protocols used include; Laboratory Checks inserted 1 in 20 samples, CRM inserted 1 in 30 samples and Assay Repeats randomly selected 1 in 15 samples. QA/QC analysis of this data indicates the levels of accuracy and precision are acceptable with no significant bias observed.

Criteria	JORC Code Explanation	Commentary
Verification of sampling and assaying	 The verification of significant intersections by either independent or alternative company personnel. The use of twinned holes. Documentation of primary data, data entry procedures, data verification, data storage (physical and electronic) protocols. Discuss any adjustment to assay data. 	• Virtual twinned holes have been drilled in several instances across all sites with no significant issues highlighted. Drillhole data is also routinely confirmed by development assay data in the operating environment.
Location of data points	 Accuracy and quality of surveys used to locate drill holes (collar and down-hole surveys), trenches, mine workings and other locations used in Mineral Resource estimation. Specification of the grid system used. Quality and adequacy of topographic control. 	

Criteria	JORC Code Explanation	Commentary
Data spacing and distribution	 Data spacing for reporting of Exploration Results. Whether the data spacing and distribution is sufficient to establish the degree of geological and grade continuity appropriate for the Mineral Resource and Ore Reserve estimation procedure(s) and classifications applied. Whether sample compositing has been applied. 	 A LIDAR survey over the project area was undertaken in 2012 and results are in agreement with survey pickups of pits, low-grade stockpiles and waste dumps. Historic drilling by Homestake was routinely surveyed at 25m, 50m and every 50m thereafter, using a single shot CAMTEQ survey tool. RC holes have a nominal setup azimuth applied. Perilya YLRC series holes had survey shots taken by gyro every 10m. Historic drilling in the area did not appear to have any significant problems with hole deviation. Drilling by RNI / WGX was picked up by DGPS on MGA94. Downhole surveys were taken by digital single shot camera every 50m or via a gyro survey tool. HGO Drilling in the underground environment at Trident is nominally carried-out on 20m x 30m spacing for resource definition and in filled to a 10m x 15m spacing with grade control drilling. At Trident the drill spacing below the 500RL widens to an average of 40m x 80m.
		 CMGP Data spacing is variable dependent upon the individual orebody under consideration. A lengthy history of mining has shown that this approach is appropriate for the Mineral Resource estimation process and to allow for classification of the resources as they stand. Compositing is carried out based upon the modal sample length of each individual domain. FGP Drillhole spacing is a nominal 40m x 40m that has been in-filled to a nominal 20m x 20m in the main zone of mineralisation at Yarlarweelor, Callie's and Eldorado with 10m x10m RC grade control within the limits of the open pits. The spacing is considered sufficient to establish geological and grade continuity for appropriate Mineral Resource classification. During the historic exploration phase, samples were composited to 4m by spearing 1m bulk samples. Where the assays returned results greater than 0.15ppm Au, the original 1m bulk samples were split using a 3-tier riffle splitter and analysed as described above.

Criteria	JORC Code Explanation	Commentary
Orientation of data in relation to geological structure	 Whether the orientation of sampling achieves unbiased sampling of possible structures and the extent to which this is known, considering the deposit type. If the relationship between the drilling orientation and the orientation of key mineralised structures is considered to have introduced a sampling bias, this should be assessed and reported if material. 	 infrastructure constraints / topography allows. Development sampling is nominally undertaken normal to the various orebodies. Where drilling angles are sub optimal the number of samples per drill hole used in the estimation has been limited to reduce any potential bias. It is not considered that drilling orientation has introduced an appreciable sampling has
Sample security	• The measures taken to ensure sample security.	• The core is transported to the core storage facility by either drilling company personnel or geological staff. Once at the facility the samples are kept in a secure location while logging and sampling is being conducted. The storage facility is enclosed by a fence which is locked at night or when the geology staff are absent. The samples are transported to the laboratory facility or collection point by geological staff.
Audits or reviews • The results of any audits or reviews of sample techniques and data	 HGO A review of the grade control practices on site has been undertaken by an external consultant. No formal external audit or review has been performed on the resource estimate. Site generated resources and reserves and the parent geological data is routinely reviewed by the Westgold Corporate technical team. CMGP Site generated resources and reserves and the parent geological data is routinely reviewed by the Westgold Corporate technical team. 	
		 FGP Site generated resources and reserves and the parent geological data is routinely reviewed by the Westgold Corporate technical team.

SECTION 2 REPORTING OF EXPLORATION RESULTS

(Criteria listed in the preceding section also apply to this section.)

Criteria	JORC Code Explanation	Commentary
Mineral tenement and land tenure status	 Type, reference name/number, location and ownership including agreements or material issues with third parties such as joint ventures, partnerships, overriding royalties, native title interests, historical sites, wilderness or national park and environmental settings. The security of the tenure held at the time of reporting along with any known impediments to obtaining a licence to operate in the area. 	 State Royalty of 2.5% of revenue applies to all tenements. The Trident Resource is located within mining leases M15/0642, M15/0351 and M15/0348. M15/0351 and M15/0642 also incur the Morgan Stanley royalty of 4% of revenue after 100,000oz of production and the Morgan Stanley price participation royalty at 10% of incremental revenue for gold prices above AUD\$600/oz. M15/0642 is also subject to the Mitchell Royalty at AUD\$32/oz. The Chalice Resource is located on mining lease M15/0786. There are no additional royalties.

Criteria	JORC Code Explanation	Commentary
		СМБР
	Native title interests are recorded against several CMGP tenements.	
		The CMGP tenements are held by the Big Bell Gold Operations
		• (BBGO) of which Westgold has 100% ownership.
		• Several third party royalties exist across various tenements at CMGP, over and above the state government royalty.
		• BBGO operates in accordance with all environmental conditions set down as conditions for grant of the leases.
		There are no known issues regarding security of tenure.
		There are no known impediments to continued operation. FGP
		• The Fortnum Gold Project tenure is 100% owned by Westgold through subsidiary company Aragon Resources Pty. Ltd.
		• Various Royalties apply to the package. The most pertinent being;
		» \$10/oz after first 50,000oz (capped at \$2M)- Perilya
		» State Government – 2.5% NSR
		The tenure is currently in good standing.
Exploration done by	Acknowledgment and appraisal of exploration by	• The HGO region has an exploration and production history in excess of 30 years.
other parties	other partie	• The CMGP tenements have an exploration and production history in excess of 100 years.
		• The FGP tenements have an exploration and production history in excess of 30 years.
		Westgold work has generally confirmed the veracity of historic exploration data.
Geology	Deposit type, geological setting and style of	HGO
	mineralisation.	• Trident is hosted primarily within a thick, weakly differentiated gabbro with subordinate mafic and ultramafic lithologies and comprises a series of north-northeast trending, shallowly north-plunging mineralised zones. The deposit comprises two main mineralisation styles; large wallrock-hosted ore-zones comprising sigmoidal quartz tensional vein arrays and associated metasomatic wall rock alteration hosted exclusively within the gabbro;
		• and thin, lode-style, nuggetty laminated quartz veins that formed primarily at sheared lithological contacts between the various mafic and ultramafic lithologies.
		• Lake Cowan mineralisation can be separated into two types. Structurally controlled primary mineralisation in ultramafics, basalts and felsics host (e.g. Louis, Josephine and Napoleon), and saprolite / palaeochannel hosted supergene hydromorphic deposits, including Sophia, Brigitte and Atreides.

Criteria	JORC Code Explanation	Commentary	
		СМБР	
		• The CMGP is located in the Achaean Murchison Province, a granite-greenstone terrane ir northwest of the Yilgarn Craton. Greenstone belts trending north-northeast are separated by gra gneiss domes, with smaller granite plutons also present within or on the margins of the belts.	
		• Mineralisation at Big Bell is hosted in the shear zone (Mine Sequence) and is associated with the peak metamorphic retrograde assemblages. Stibnite, native antimony and trace arsenopyrite disseminated through the K-feldspar-rich lode schist. These are intergrown with pyrite and pyrrh and chalcopyrite. Mineralisation outside the typical Big Bell host rocks (KPSH), for example 1, and Shocker, also display a very strong W-As-Sb geochemical halo.	e are hotite
		 Numerous gold deposits occur within the Cuddingwarra Project area, the majority of which hosted within the central mafic-ultramafic ± felsic porphyry sequence. Within this broad framew mineralisation is shown to be spatially controlled by competency contrasts across, and flexures a layer-parallel D2 shear zones, and is maximised when transected by corridors of northeast str D3 faults and fractures. 	work, along,
		• The Great Fingall Dolerite hosts the majority gold mineralisation within the portion of the greens belt proximal to Cue (The Day Dawn Project Area). Unit AGF3 is the most brittle of all the five and this characteristic is responsible for its role as the most favourable lithological host to mineralisation in the Greenstone Belt.	units
		FGP	
		• The Fortnum deposits are Paleoproterozoic shear-hosted gold deposits within the Fortnum We a localised thrust duplex of Narracoota Formation within the overlying Ravelstone Formation. stratigraphic formations comprise part of the Bryah Basin in the Capricorn Orogen, Western Austr	Both
		 The Horseshoe Cassidy deposits are hosted within the Ravelstone Formation (siltstone and argin and Narracoota Formation (highly-altered, moderate to strongly deformed mafic to ultramafic roo The main zone of mineralisation is developed within a horizon of highly altered magnesian bar Gold mineralisation is associated with strong vein stock works that are confined to the altered magnesite of the altered magnesis of two types; stockwork proximal silica-carbonate-fuchsite-haematite-pyrited distal silica-haematite-carbonate+/- chlorite. 	ocks). asalt. mafic.
		• The Peak Hill district represents remnants of a Proterozoic fold belt comprising highly defor trough and shelf sediments and mafic / ultramafic volcanics, which are generally moder metamorphosed (except for the Peak Hill Metamorphic Suite).	

Criteria	JORC Code Explanation	Commentary
Drill hole Information	• A summary of all information material to the understanding of the exploration results including a tabulation of the following information for all Material drill holes:	• Tables containing drillhole collar, downhole survey and intersection data are included in the body of the announcement.
	» easting and northing of the drill hole collar	
	» elevation or RL (Reduced Level – elevation above sea level in metres) of the drill hole collar	
	» dip and azimuth of the hole	
	» down hole length and interception depth	
	» hole length.	
	• If the exclusion of this information is justified on the basis that the information is not Material and this exclusion does not detract from the understanding of the report, the Competent Person should clearly explain why this is the case.	
Data aggregation	 In reporting Exploration Results, weighting averaging techniques, maximum and/or minimum grade truncations (eg cutting of high grades) and cut-off grades are usually Material and should be stated. Where aggregate intercepts incorporate short lengths of high grade results and longer lengths of low grade results, the procedure used for such aggregation should be stated and some typical examples of such aggregations should be shown in detail. 	All results presented are length weighted.
methods		No high-grade cuts are used.
		• Reported results contain no more than two contiguous metres of internal dilution below 1g/t.
		• Results are reported above a variety of gram / metre cut-offs dependent upon the nature of the hole. These are cut-offs are clearly stated in the relevant tables.
		• No metal equivalent values are stated.
	• The assumptions used for any reporting of metal equivalent values should be clearly stated.	
Relationship between	• These relationships are particularly important in the	Unless indicated to the contrary, all results reported are true width.
mineralisation widths and intercept lengths	 reporting of Exploration Results. If the geometry of the mineralisation with respect to the drill hole angle is known, its nature should be reported. 	• Given restricted access in the underground environment the majority of drillhole intersections are not normal to the orebody.
	• If it is not known and only the down hole lengths are reported, there should be a clear statement to this effect (eg 'down hole length, true width not known').	

Criteria	JORC Code Explanation	Commentary
Diagrams	• Appropriate maps and sections (with scales) and tabulations of intercepts should be included for any significant discovery being reported These should include, but not be limited to a plan view of drill hole collar locations and appropriate sectional views.	
Balanced reporting	• Where comprehensive reporting of all Exploration Results is not practicable, representative reporting of both low and high grades and/or widths should be practiced to avoid misleading reporting of Exploration Results.	
Other substantive exploration data	Other exploration data, if meaningful and material, should be reported including (but not limited to): geological observations; geophysical survey results; geochemical survey results; bulk samples – size and method of treatment; metallurgical test results; bulk density, groundwater, geotechnical and rock characteristics; potential deleterious or contaminating substances.	
Further work	• The nature and scale of planned further work (eg tests for lateral extensions or depth extensions or large-scale step-out drilling).	
	• Diagrams clearly highlighting the areas of possible extensions, including the main geological interpretations and future drilling areas, provided this information is not commercially sensitive.	

SECTION 3 ESTIMATION AND REPORTING OF MINERAL RESOURCES

(Criteria listed in section 1, and where relevant in section 2, also apply to this section.)

Criteria	JORC Code Explanation	Commentary
Database integrity	 Measures taken to ensure that data has not been corrupted by, for example, transcription or keying errors, between its initial collection and its use for Mineral Resource estimation purposes. Data validation procedures used. 	management system stored on a secure SQL server.
Site visits	 Comment on any site visits undertaken by the Competent Person and the outcome of those visits. If no site visits have been undertaken indicate why this is the case. 	

Criteria	JORC Code Explanation	Commentary
Geological interpretation	 Confidence in (or conversely, the uncertainty of) the geological interpretation of the mineral deposit. Nature of the data used and of any assumptions made. The effect, if any, of alternative interpretations on Mineral Resource estimation. The use of geology in guiding and controlling Mineral Resource estimation. The factors affecting continuity both of grade and geology. 	 HGO Current and historical mining activities across the Higginsville region provide significant confidence in the geological interpretation of all projects. No alternative interpretations are currently considered viable. In all cases the local lithological and structural geology has been used to inform the interpretive process. All available information from drilling, underground mapping and pit mapping has been considered during interpretation. The Trident, Corona, Fairplay, Vine and Two boys deposits are all hosted within a suite of east over west thrust repeated mafic, ultramafic and sedimentary rocks. In all cases the most favourable host is of mafic composition, generally gabbro and to a lesser extent basalt. Together the deposits form what is locally referred to as the Higginsville Line of Lode, a 5km long, northnortheast striking mineralised corridor of historic and current mining operations. Steep west and shallow east have been identified as the most favourable structural orientations for mineralisation. At Chalice, multiple generations of unmineralised felsic intrusive cross cut the host amphibolite and influence both the volume and the grade, through contact remobilisation, of the mineralisation. The Resource Estimate is sensitive to the volume of unmineralised felsics within the mineralised horizon. At both Chalice and Lake Cowan there is a lack of consistent visual proxies for mineralisation, making accurate ore delineation difficult. High-grade zones within the palaeochannels are the result of a more preferential depositional environment due to changes in strike of the palaeochannel.
		 CMGP Mining has occurred since 1800's providing significant confidence in the currently geological interpretation across all projects. No alternative interpretations are currently considered viable. Geological interpretation of the deposit was carried out using a systematic approach to ensure that the resultant estimated Mineral Resource figure was both sufficiently constrained, and representative of the expected sub-surface conditions. In all aspects of resource estimation the factual and interpreted geology was used to guide the development of the interpretation. The structural regime is the dominant control on geological and grade continuity at the CMGP. Lithological factors such as rheology contrast are secondary controls on grade distribution.

Criteria	JOI	RC Code Explanation	Сог	mmentary
				FGP
			•	Low-grade stockpiles are derived from previous mining of the mineralisation styles outlined above.
			•	Geological matrixes were established to assist with interpretation and construction of the estimation domains.
			•	Confidence in the interpretation is high as the geometry, geology, alteration and tenor of the mineralised zones was observed to be consistent along strike and down dip
			•	The interpretations was based on 10m and 20m north-south spaced sections.
			•	The information used in the construction and estimation of the respective resources mineralisation is based on Air Core (AC), Reverse Circulation (RC) and Diamond Drill (DDH) hole information. The AC was included in the poorly information estimation domains and this was considered during the classification of these domains.
			•	Oxidation surfaces were constructed from the logged information on 20m north south sections.
Dimensions	•	The extent and variability of the Mineral Resource		HGO
	width, and dept	expressed as length (along strike or otherwise), plan width, and depth below surface to the upper and	•	The Trident mineral resource extends over 680m in strike length, 350m in lateral extent and 940m in depth.
		lower limits of the Mineral Resource.	•	Chalice mineralisation has been defined over a strike length of 700m, a lateral extent of 200m and a depth of 650m.
			•	The Lake Cowan resource has been defined over a strike length of >1.5Km, a lateral extent of >500m and to a depth of >150m.
				CMGP
			•	Individual deposit scales vary across the CMGP.
			•	The Big Bell Trend is mineralised a strike length of >3,900m, a lateral extent of up +50m and a depth of over 1,500m.
			•	Great Fingall is mineralised a strike length of >500m, a lateral extent of >600m and a depth of over 800m.
			•	Black Swan South is mineralised a strike length of >1,700m, a lateral extent of up +75m and a depth of over 300m.

Criteria	JORC Code Explanation	Commentary
Estimation and modelling techniques	 The nature and appropriateness of the estimation technique(s) applied and key assumptions, including treatment of extreme grade values, domaining, interpolation parameters and maximum distance of extrapolation from data points. If a computer assisted estimation method was chosen include a description of computer software and parameters used. The availability of check estimates, previous estimates and/or mine production records and whether the Mineral Resource estimate takes appropriate account of such data. The assumptions made regarding recovery of by-products. Estimation of deleterious elements or other non-grade variables of economic significance (eg sulphur for acid mine drainage characterisation). In the case of block model interpolation, the block size in relation to the average sample spacing and the search employed. Any assumptions about correlation between variables. Description of how the geological interpretation was used to control the resource estimates. Discussion of basis for using or not using grade cutting or capping. The process of validation, the checking process used, the comparison of model data to drill hole data, and use of reconciliation data if available. 	 For match, onlated, two boys, the and Lake cowant the modelling and estimation work was undertaken by Alacer Gold and carried out in Vulcan 3D mining software. For Alacer Gold estimates the drill hole data to be used in the process was first validated. The initial interpretation was then completed on 1:250 scale hardcopy cross sections, long sections and level plans, this interpretation was then validated by either the senior geologists or the Chief Geologist before then being digitised into the Vulcan 3D modelling package. The digitised polygons form the basis of the three dimensional orebody wireframe. Wireframing is then carried out using a combination of automated stitching algorithms and manual triangulation to create an accurate three dimensional representation of the sub-surface mineralised body.

Criteria	JORC Code Explanation	Commentary
		• No by-products or deleterious elements are estimated. No assumptions have been made about the correlation between variables.
		• The estimation is validated using the following: a visual interrogation, a comparison of the mean composite grade to the mean block grade for each domain, a comparison of the wireframe volume to the block volume for each domain, Grade trend plots (moving window statistics), comparison to the previous resource estimate.
		• The resource is then depleted for mining voids and subsequently classified in line with JORC guidelines utilising a combination of various estimation derived parameters and geological / mining knowledge.
		• Production reconciliation data is regularly used to check the performance of the estimate and to adjust parameters is necessary. Good reconciliation between mine claimed figures and milled figures is routinely achieved.

Criteria	JORC Code Explanation	Commentary
		СМБР
		• All modelling and estimation work undertaken by Westgold is carried out in three dimensions via Surpac Vision.
		• After validating the drillhole data to be used in the estimation, interpretation of the orebody is undertaken in sectional and / or plan view to create the outline strings which form the basis o the three dimensional orebody wireframe. Wireframing is then carried out using a combination o automated stitching algorithms and manual triangulation to create an accurate three dimensional representation of the sub-surface mineralised body.
		• Drillhole intersections within the mineralised body are defined, these intersections are then used to flag the appropriate sections of the drillhole database tables for compositing purposes. Drillholes are subsequently composited to allow for grade estimation. In all aspects of resource estimation the factual and interpreted geology was used to guide the development of the interpretation.
		 Once the sample data has been composited, a statistical analysis is undertaken to assist with determining estimation search parameters, top-cuts etc. Variographic analysis of individual domains is undertaken to assist with determining appropriate search parameters. Which are then incorporated with observed geological and geometrical features to determine the most appropriate search parameters.
		• An empty block model is then created for the area of interest. This model contains attributes set a background values for the various elements of interest as well as density, and various estimation parameters that are subsequently used to assist in resource categorisation. The block sizes used in the model will vary depending on orebody geometry, minimum mining units, estimation parameters and levels of informing data available.
		 Grade estimation is then undertaken, with ordinary kriging estimation method is considered as standard, although in some circumstances where sample populations are small, or domains are unable to be accurately defined, inverse distance weighting estimation techniques will be used Both by-product and deleterious elements are estimated at the time of primary grade estimation i required. It is assumed that by-products correlate well with gold. There are no assumptions made about the recovery of by-products.
		• The resource is then depleted for mining voids and subsequently classified in line with JORC guidelines utilising a combination of various estimation derived parameters and geological / mining knowledge
		• This approach has proven to be applicable to Westgold's gold assets.
		• Estimation results are routinely validated against primary input data, previous estimates and mining output.
		Good reconciliation between mine claimed figures and milled figures was routinely achieved during past production history.

Criteria	JORC Code Explanation	Con	nmentary
			FGP
		•	All modelling and estimation work undertaken by Westgold is carried out in three dimensions with Surpac Vision, Snowden's Supervisor v8.3 and or Isatis 2015.
		•	Ordinary kriging (OK) and Localised Indicator Kriging (LIK) has been used. LIK was used for the estimation of all Jasperoid related estimation domains due to mosaic mineralisation style. Length weighting of assay values related to surveyed volumes was undertaken for low-grade stockpiles.
		•	All estimates were validated where possible against historical production records and previous estimates.
		•	After validating the drillhole data to be used in the estimation, interpretation of the orebody is undertaken in sectional and / or plan view to create the outline strings which form the basis of the three dimensional orebody wireframe. Wireframing was carried out using a combination of automated stitching algorithms and manual triangulation to create an accurate three dimensional representation of the sub-surface mineralised body. Domaining was constructed on 20m and 10m spaced sections and was based on logged lithologies, quartz percentage and gold value.
		•	Drillhole intersections within the mineralised body are defined; these intersections are then used to flag the appropriate sections of the drillhole database tables for compositing purposes. Assay data was composited to 1m downhole using Surpac "best fit" algorithm. The "best fit" algorithm eliminates residual composites and the estimation domains boundaries defined the start and end position of the compositing routine. In all aspects of resource estimation; the factual and interpreted geology was used to guide the development of the interpretation.
		•	Support analysis of the difference drill types (Air Core (AC), Reverse Circulation (RC) and Diamond Drill holes (DDH)) was performed and the mixing these deemed acceptable. The AC drill holes were used in the estimation of the poorly informed estimation domains.
		•	Statistical analysis was carried out on the composited data to assist with determining estimation search parameters, top-cuts and spatial continuity. Data for some of the domains exhibit an increased degree of skewness and top-cuts were applied to reduce the skewness of distribution. The appropriateness of the top-cuts was assessed for each domain utilising log-probability plots, mean and variance plots, histograms and univariate statistics for the composite Au variable.
			Variogram modelling was undertaken using Isatis [™] software and defined the spatial continuity of gold within all domains and these parameters were used for the interpolation process. Indicator variograms were generated within the Jasperoid related estimation domains to the used in the LIK estimation process.
		•	Volume models were generated in Surpac using topographic surfaces, oxidation surfaces and mineralised zone wireframes as constraints.
		•	Quantitative Kriging Neighbourhood Analysis was used optimise the search parameters.

Criteria	JORC Code Explanation	Commentary
		• Search ellipses were aligned parallel to the maximum continuity defined during the variographic analysis. The search dimensions, generally, approximated the ranges of the interpreted variograms and ranged from 50 to 100m. The minimum and maximum number of samples range from 7 to 11 and 18 to 30, respectively. Second and third pass searches were implement to fill the un-estimated cells / blocks if they were not estimated during the first search pass and these search parameters involved increasing in the search distances and reducing in the minimum number of samples used in the estimation process.
		• The extrapolation was control through the interpreted estimation domains, which was limited to half the drill hole spacing within section and half the section spacing between sections.
		• Block estimation for gold was undertaken using Isatis [™] and hard boundaries were used between domains for estimation of gold grade.
		• No assumptions were made about recovery during the OK and LIK estimation processes.
		• Grade estimation was undertaken, with the ordinary kriging (OK) estimation method for all non- jasperoid related estimation domains.
		 Check estimates were run using Localised Uniform Conditioning (LUC) for the LIK estimation domains, which produces a similar form of result to LIK. The LIK and LUC models were compared, with reasonable agreement at lower cut-offs and differences at higher cut-offs reflecting higher estimated gold variability in the LIK model. The LIK is believed to be better suited to the style of mineralisation for the Jasperoid related estimation domains.
		• The estimation is validated using the following: a visual interrogation, a comparison of the mean composite grade to the mean block grade for each domain, a comparison of the wireframe volume to the block volume for each domain, grade trend plots (moving window statistics), comparison to the previous resource estimate.
		• The only element of economic interest modelled is gold.
		• The Isatis [™] block models were transferred and imported to Surpac Mining Software. The transfer and importing process was validated against the Isatis [™] block model. The resource was then depleted for mining voids and subsequently classified in line with JORC guidelines utilising a combination of various estimation derived parameters and geological / mining knowledge.
Moisture	Whether the tonnages are estimated on a d basis or with natural moisture, and the method determination of the moisture content.	
Cut-off parameters	• The basis of the adopted cut-off grade(s) or qual parameters applied.	• The cut off grades used for the reporting of the Mineral Resources have been selected based on the style of mineralisation, depth from surface of the mineralisation and the most probable extraction technique.

Criteria	JORC Code Explanation	Commentary
Mining factors or assumptions	 Assumptions made regarding possible mining methods, minimum mining dimensions and internal (or, if applicable, external) mining dilution. It is always necessary as part of the process of determining reasonable prospects for eventual economic extraction to consider potential mining methods, but the assumptions made regarding mining methods and parameters when estimating Mineral Resources may not always be rigorous. Where this is the case, this should be reported with an explanation of the basis of the mining assumptions made. 	 HGO The principle extraction method at Trident is. For the narrow vein systems at Trident bench stoping is employed. CMGP Variable by deposit. FGP Conventional open cut mining with 120t class hydraulic backhoe excavators and 90t rigid dump trucks. 2m minimum mining width has been assumed. No mining dilution or ore loss has been modelled in the resource model or applied to the reported Mineral Resource.
Metallurgical factors or assumptions	• The basis for assumptions or predictions regarding metallurgical amenability. It is always necessary as part of the process of determining reasonable prospects for eventual economic extraction to consider potential metallurgical methods, but the assumptions regarding metallurgical treatment processes and parameters made when reporting Mineral Resources may not always be rigorous. Where this is the case, this should be reported with an explanation of the basis of the metallurgical assumptions made.	 HGO Metallurgical test work is carried out on a project by project basis. The Higginsville plant is approximately 5.5 years old and routinely averages over 96% recovery when being fed with Trident material. CMGP Not considered for Mineral Resource. Applied during the Reserve generation process. FGP Horizons were modelled based on oxidation state of the host rocks, taken from the drilling information. These were: transported and lateritic residuum, oxidised, transitional and fresh. Jasperoid was flagged in the model due to its hardness and differing heap leach characteristics as identified in recent metallurgical scoping studies.
Environmental factors or assumptions	 Assumptions made regarding possible waste and process residue disposal options. It is always necessary as part of the process of determining reasonable prospects for eventual economic extraction to consider the potential environmental impacts of the mining and processing operation. While at this stage the determination of potential environmental impacts, particularly for a greenfields project, may not always be well advanced, the status of early consideration of these potential environmental impacts should be reported. Where these aspects have not been considered this should be reported with an explanation of the environmental assumptions made. 	 for underground operations. Process water is pumped 30 km from the Chalice open pit to the Aphrodites pit from which it is stored prior to pumping to the process mill Potable water is pumped from the Coolgardie–Norseman water pipe line and is provided by the state water provider.

Criteria	JORC Code Explanation	Commentary
Bulk density	 Whether assumed or determined. If assumed, the basis for the assumptions. If determined, the method used, whether wet or dry, the frequency of the measurements, the nature, size and representativeness of the samples. The bulk density for bulk material must have been measured by methods that adequately account for void spaces (vugs, porosity, etc), moisture and differences between rock and alteration zones within the deposit. Discuss assumptions for bulk density estimates used in the evaluation process of the different materials. 	 For Trident bulk densities were assessed via test work and assigned to the model. Samples were selected to cover the full range of lithology types and ore types across the deposit. Individual unbroken half core samples of approximately 30cm length were randomly selected from within specified metre intervals. Samples were sent to the Genalysis Laboratory in Kalgoorlie, where mass and volumes (by water immersion) were measured and bulk density calculated. Where no drill core or other direct measurements are available, SG factors have been assumed based on similarities to other zones of mineralisation / lithologies or from historic production records.
		 CMGP Bulk density of the mineralisation at the CMGP is variable and is for the most part lithology rather than mineralisation dependent. Bulk density sampling is undertaken via assessments of drill core and grab samples. A significant past mining history has validated the assumptions made surrounding bulk density at the CMGP. FGP A large suite of bulk density determinations have been carried out across the project area. The bulk densities were separated into different weathering domains and lithological domains (i.e. jasperoid domains). Density determinations were made on diamond drill core representing mineralisation utilised the water immersion method (Archimedes Principle).
Classification	 The basis for the classification of the Mineral Resources into varying confidence categories. Whether appropriate account has been taken of all relevant factors (ie relative confidence in tonnage/grade estimations, reliability of input data, confidence in continuity of geology and metal values, quality, quantity and distribution of the data). Whether the result appropriately reflects the Competent Person's view of the deposit. 	 derived parameters, input data and geological / mining knowledge. This approach considers all relevant factors and reflects the Competent Person's view of the deposit
Audits or reviews	• The results of any audits or reviews of Mineral Resource estimates.	 Resource estimates are peer reviewed by the Corporate technical team. No external reviews have been undertaken.

Criteria	JORC Code Explanation	Commentary
Discussion of relative accuracy/ confidence	 Where appropriate a statement of the relative accuracy and confidence level in the Mineral Resource estimate using an approach or procedure deemed appropriate by the Competent Person. For example, the application of statistical or geostatistical procedures to quantify the relative accuracy of the resource within stated confidence limits, or, if such an approach is not deemed appropriate, a qualitative discussion of the factors that could affect the relative accuracy and confidence of the estimate. The statement should specify whether it relates to global or local estimates, and, if local, state the relevant tonnages, which should be relevant to technical and economic evaluation. Documentation should include assumptions made and the procedures used. These statements of relative accuracy and confidence of the estimate should be compared with production data, where available. 	and local scale.

SECTION 4 ESTIMATION AND REPORTING OF ORE RESERVES

(Criteria listed in section 1, and where relevant in sections 2 and 3, also apply to this section.)

Criteria	JORC Code Explanation	Commentary
Mineral Resource estimate for conversion to Ore Reserves	 Description of the Mineral Resource estimate used as a basis for the conversion to an Ore Reserve. Clear statement as to whether the Mineral Resources are reported additional to, or inclusive of, the Ore Reserves. 	or Measured Resource. Indicated Resources are only upgraded to Probable Reserves after adding appropriate modifying factors. Some Measured Resource may be classified as Proven Reserves and
Site visits	 Comment on any site visits undertaken by the Competent Person and the outcome of those visits. If no site visits have been undertaken indicate why this is the case. 	

Criteria	JORC Code Explanation	Commentary
Study status	 The type and level of study undertaken to enable Mineral Resources to be converted to Ore Reserves. The Code requires that a study to at least Pre- Feasibility Study level has been undertaken to convert Mineral Resources to Ore Reserves. Such studies will have been carried out and will have determined a mine plan that is technically achievable and economically viable, and that material Modifying Factors have been considered 	 HGO Mining is in progress at HGO. The Trident Underground mine began production in late 2008. The mining methodology, design layouts, production performance, mining modifying factors and cost profiles used in the 2015 Mineral Reserve are therefore reflective of this history. Underground mining costs have been derived from the current Australian Contract Mining (ACM) rates
		 of the Measured and Indicated resources is completed using actual costs, operating parameters and modifying factors. An annual update of Ore Reserves is completed on this basis. FGP The Fortnum Gold Mine Operation ceased production in May 2007 when owned by Gleneagle Gold. Previous to this the operation was operated by Perilya and Homestake, and first began commercial mining operations in the late 1980's. Extensive mining and processing records are therefore available in each of the deposits.
	 Various open pit styles and host domains have been mined since discovery of the area by Homestake in 1980's. Mining during this time has ranged from open pit cut backs, virgin surface excavations to extensional underground developments. The Fortnum Gold Mine Open Pit and Underground inventory had a Pre-feasibility study completed by WGX in early 2016. Additional cost details, operational constraints and a revision of the Resources (with classification) have continued since this initial financial evaluation. A Feasibility Study was completed on these revisions and therefore forms the basis for this Reserve statement. The Fortnum Gold Mine is now at a budgetary level analysis with specific details on processing components and reagent costs, specific mining contractor cost profiles, contractual haulage costs, power provider unit rates as well as site specific G&A 	
Cut-off parameters	The basis of the cut-off grade(s) or quality parameters applied.	

Criteria	JORC Code Explanation	Commentary
Mining factors or assumptions	 The method and assumptions used as reported in the Pre-Feasibility or Feasibility Study to convert the Mineral Resource to an Ore Reserve (i.e. either by application of appropriate factors by optimisation or by preliminary or detailed design). The choice, nature and appropriateness of the selected mining method(s) and other mining parameters including associated design issues such as pre-strip, access, etc. The assumptions made regarding geotechnical parameters (eg pit slopes, stope sizes, etc), grade control and pre-production drilling. The major assumptions made and Mineral Resource model used for pit and stope optimisation (if appropriate). The mining dilution factors used. Any minimum mining widths used. The manner in which Inferred Mineral Resources are utilised in mining studies and the sensitivity of the outcome to their inclusion. The infrastructure requirements of the selected mining methods. 	 designs rather than Resource conversion factors or Whittle optimisations. HGO Mining methodologies for underground Reserves centre on long hole open stoping. However, there are areas which are designed as narrow vein up hole or flat bench stoping. All methods described in the Reserve have either been trialled successfully and/or implemented historically. The stope design parameters take into account the different mining shapes and are based on specific geology and geotechnical domains associated with those areas. Stope shapes, level layouts and extraction sequences are designed cognisant of local and regional ground conditions. Where deteriorating ground conditions are expected or where significant fault planes run adjacent to mineralisation, stope shapes are altered to encompass these conditions and sequenced early to ensure recovery is possible. Dilution factors vary pending the orebody style and host rock conditions as well as from mining sequence and development layouts.

Criteria	JORC Code Explanation	Commentary
		• With the implementation of paste filling at Trident and the utilisation of remote loaders with telecabins, a 100% mining recovery factor is applied to the stope physicals.
		No Inferred resources are included with the Reserve Statement.
		• Both underground mines are established production centres and have been in operation for several years. Mining methodologies forecasted in the Reserve are those currently being utilised.
		• Conventional open pit mining methodologies and sequencing have been applied to open pits.
		• A 6% dilution factor has been applied to Louis Reserve.
		• Louis has a 95% mining recovery factor.
		• Wall angles used in the Louis Pit are reflective of the historical parameters used.
		• Lake Cowan has pre-existing haulage routes and site earthworks. Re-establishment of the haulage route into Higginsville has been costed as is included within the economic analysis.
		СМБР
		• Pit and underground reserves have all been subject to detailed mine design.
		• Stockpile resources have been converted to reserves by application of appropriate modifying factors.
		Feasibility Evaluations have incorporated dewatering requirements.
		• Open Pit geotechnical parameters have been supplied by Geotechnical Consultant following site inspection.
		Open Pits have been designed to ensure a minimum 25m bench width.
		FGP
		Open Pit Methodology.
		• Following consideration of the various modifying factors the following rules were applied to the reserve estimation process for the conversion of measured and indicated resource to reserve for suitable evaluation.
		• The mining shape in the reserve estimation is generated by a wireframe (geology interpretation of the ore zone) which overlays the block model. Where the wire frame cuts the primary block, sub blocks fill out the remaining space to the wire frame boundary (effectively the mining shape). It is reasonable to assume that the mining method can selectively mine to the wire frame boundary with the additional dilution provision stated in point 4 below.

Criteria	JORC Code Explanation	Con	nmentary
		•	Ore Reserves are based on Pit shape designs – with appropriate modifications to the original Whittle Shell outlines to ensure compliance with practical mining parameters.
		•	Geotechnical parameters allied to the Open Pit Reserves are either based on observed existing pit shape specifics or domain specific expectations / assumptions. Various geotechnical reports and retrospective reconciliations were considered in the 2016 design parameters. A majority of the open pits have a final design wall angle of 38-420, which is seen as conservative.
		•	Dilution of the ore through the mining process has been accounted for within the Reserve quoted inventory. Various dilution ratios are used to represent the style of mineralization. Where continuous, consistent ore boundaries and grade represent the mineralised system the following factors are applied: oxide 15%, transitional 17% and fresh 19%. In circumstances where the orebody is less homogenous above the COG then the following dilution factors are applied in order to model correctly the inherent variability of extracting discrete sections of the pit floor: oxide 17%, transitional 19% and fresh 21%. To ensure clarity, the following percentages are additional ore mined in relation to excavating the wire frame boundary as identified in point 1 above, albeit at a grade of 0.0 g/t. The amount of dilution is considered appropriate based on orebody geometry, historical mining performance and the size of mining equipment to be used to extract ore.
		•	Expected mining recovery of the ore has been set at 93%.
		•	Minimum Mining widths have been accounted for in the designs, with the utilization of 90T trucking parameters.
		•	No specific ground support requirements are needed outside of suitable pit slope design criteria based on specific geotechnical domains.
		•	Mining sequence is included in the mine scheduling process for determining the economic evaluation and takes into account available operating time and mining equipment size and performance.
		•	No Inferred material is included within the open pit statement, though in various pit shapes inferred material is present. In these situations this inferred material is classified as waste.
			Underground Methodology.
		•	All Underground Reserves are based on 3D design strings and polygon derived stope shapes following the Measured and Indicated Resource (in areas above the COG). A complete mine schedule is then derived from this design to create a LOM plan and financial analysis.
		•	Mining methodology is based on previous mining experience. All mining systems within the Reserve statement are standardized, mechanized Western Australian methods.
		•	In large disseminated orebodies a sub level open stoping or single level bench stoping production methodology is used.
		•	In narrow vein laminated quartz hosted domains a conservative narrow bench style mining method is used.
		•	In narrow flat dipping deposits a Flat Long Hole process is adopted (with fillets in the footwall for rill angle) and or Jumbo stoping.

Criteria	JORC Code Explanation	Commentary
		• Stope shape parameters have been based on historical data (where possible) or expected stable hydraulic radius dimensions.
		• Stope inventories have been determined by cutting the geological wireframe at above the area specific COG and applying mining dilution and ore loss factors. The ore loss ratio accounts for pillar locations between the stopes (not operational ore loss) whilst dilution allows for conversion of the geological wireframe into a minable shape as well as hangingwall relaxation. A 20% dilution factor and 10% loss ratio has been subsequently applied to the Starlight Reserve statement.
		• Minimum mining widths have been applied in the various mining methods. The only production style relevant to this constraint is 'narrow stoping' – where the minimum width is set at 1.5m in an 18.5m sub level interval.
		• Mining operational recovery for the underground mines is set at 100% due to the use of remote loading units as well as paste filling activities.
		• Stope shape dimensions vary between the various methods. Default hydraulic radii are applied to each method, and are derived either from historical production or geotechnical reports / recommendations. Where no data or exposure is available conservative HR values are used based on the contact domain type.
		• Mining sequence is included in the mine scheduling process for determining the economic evaluation and takes into account available operating time and mining equipment size and performance.
Metallurgical factors or assumptions	 The metallurgical process proposed and the appropriateness of that process to the style of mineralisation. Whether the metallurgical process is well-tested 	 HGO Gold extraction is achieved using staged crushing, ball milling with gravity concentration and Carbon in Leach. The Higginsville plant has operated since 2008 and historical recoveries on Trident ore average 97%
	technology or novel in nature.The nature, amount and representativeness of	• Treatment of ore is via conventional gravity recovery / intensive cyanidation and CIL is applied as industry standard technology.
	metallurgical test work undertaken, the nature of the metallurgical domaining applied and the corresponding metallurgical recovery factors applied.	Small scale batch leach tests on primary Louis ore have indicated lower recoveries (80%) associated with finer gold and sulphide mineralisation.
	 Any assumptions or allowances made for deleterious elements. 	 There have been no major examples of deleterious elements affecting gold extraction levels or bullion quality. Some minor variations in sulphide mineralogy have had short-term impacts on reagent consumptions.
	• The existence of any bulk sample or pilot scale test work and the degree to which such samples are considered representative of the orebody as a whole.	
	• For minerals that are defined by a specification, has the ore reserve estimation been based on the appropriate mineralogy to meet the specifications?	

Criteria	JORC Code Explanation	Commentary
		CMGP
		• A long history of processing through the existing facility demonstrates the appropriateness of the process to the styles of mineralisation considered.
		• No deleterious elements are considered, as a long history of processing has shown this to be not a material concern.
		FGP
		• Fortnum Gold Mine has an existing conventional CIL processing plant – which has been operational in various periods since the late 1980's. The plant has a nameplate capacity of 1.0Mtpa though this can be varied between 0.8-1.2Mtpa pending rosters and material type.
		• Grind size for the sulphide material has historically been 130 µm.
		• An extensive database of historical CIL recoveries as well as detailed metallurgical test work is available for the various deposits and these have been incorporated into the COG analysis and financial models.
		• For the 2016 Reserve, Plant recoveries of 93-95% have been utilised.
Environmental	 The status of studies of potential environmental impacts of the mining and processing operation. Details of waste rock characterisation and the consideration of potential sites, status of design options considered and, where applicable, the status of approvals for process residue storage and waste dumps should be reported. 	 HGO The Higginsville mine operates under and in compliance with a number of operating environmental plans, which cover its environmental impacts and outputs.
		 Waste is generally stored underground in mined out stopes. When underground stopes are not available, waste is placed on approved surface waste dumps or capping material for historical tailings dams.
		• Waste rock created from the Open Pit operations is stored alongside the pit crest.
		CMGP
		• CMGP operates under and in compliance with a number of operating environmental plans, which cover its environmental impacts and outputs.
		FGP
		The FGP has normal Western Australian permitting requirements.

Criteria	JORC Code Explanation 0	Commentary
Infrastructure		 HGO Trident is currently active and have substantial infrastructure in place including a large amount of underground infrastructure, major electrical, ventilation and pumping networks. The main Higginsville location has an operating CIL plant a fully equipped laboratory, extensive workshop, administration facilities and a 350 person single person quarters nearby. Infrastructure required for open production is also in place.
		 CMGP CMGP has an operating plant, along with extensive maintenance and administration and accommodation facilities.
		 Power and water supplies are in place. FGP
		• Fortnum Gold Mine, despite being under Care and Maintenance since 2007, has an existing operational infrastructure base with a 108 man camp facility, various water bores, existing TSF, a processing plant, airstrip, communications and main road access ways.
Costs	• The derivation of, or assumptions made, regarding projected capital costs in the study.	HGO Underground Mines
	 The methodology used to estimate operating costs. Allowances made for the content of deleterious 	• Capital Development costs are derived from the current contractor cost model (ACM). CAPEX Infrastructure costs have been sourced either from specific quotes or historical invoices.
	 elements. The source of exchange rates used in the study. 	• Operating costs are derived primarily from the current contractor cost profile (ACM). In areas where works are outside of ACM's scope, alterative contractor costs have been sourced.
	• Derivation of transportation charges.	Open Pit Mine
	The basis for forecasting or source of treatment	 CAPEX has been sourced from a specific quote (Dec 2013).
	and refining charges, penalties for failure to meet specification, etc.	 Operating costs associated with the pit operation are based on schedule of rates from various Kalgoorlie based contractors. These costs are in line with previous pit operations at HGO.
	 The allowances made for royalties payable, both Government and private. 	

Criteria	JORC Code Explanation	Commentary
		Surface and Plant
		• The HGO Plant costs are derived from historical cost profiles, with updates from recent consumable negotiations.
		Fuel and potable water rates are reflective of current market conditions.
		Site Administration and Manning costs are reflective of current conditions.
		Royalties
		 All private and state royalties have been incorporated into the Reserve cost model. CMGP
		Capital Costs were estimated as part of the DFS.
		Operating Costs were estimated as part of the DFS.
		WA State Government 2.5% applies.
		• \$5 per oz produced Royalty applies to Great Fingall Deeps.
		FGP
		• Open Pit Mining costs have been sourced from WGX CMGP operations whereby several contracting companies are undertaking mining works. These costs include pit load and haul as well as drill and blast, dewatering and maintenance. The costs are based on recent tender submissions (early 2016) for the CMGP which is located 200km south of the Fortnum Gold Mine.
		• Underground mining costs used within the Reserve process are derived from existing operational UG mines within the Kalgoorlie and Meekatharra district. They are based on current contractual schedule of rates for all mining processes covered in this Reserve statement.
		• Additional to direct mining costs, surface haulage is based on recent 2016 request for quotation. Where specific tkm rates are not available, a default value of \$0.10-0.15 /tkm has been used.
		• Processing costs are based on the 2016 Feasibility profile. These costs are in line with previous operating conditions and are aligned to the cost profile seen in WGX's neighbouring operation of CMGP.
		• Royalties applicable to the open pit, underground and stockpile inventory vary pending tenement, though a summary of these are:
		» \$10/oz after first 50,000oz (capped at \$2M)- Perilya
		» 1% NRS - Montezuma
		» State Government – 2.5% NSR
Revenue factors	 The derivation of, or assumptions made regarding revenue factors including head grade, metal or commodity price(s) exchange rates, transportation and treatment charges, penalties, net smelter returns, etc. The derivation of assumptions made of metal 	 Mine Revenue is based on the long term forecast of A\$1,550/oz. No allowance is made for silver by-products.
	or commodity price(s), for the principal metals, minerals and co-products.	

Criteria	JORC Code Explanation Co	ommentary
Market assessment	 The demand, supply and stock situation for the particular commodity, consumption trends and factors likely to affect supply and demand into the future. A customer and competitor analysis along with the identification of likely market windows for the product. Price and volume forecasts and the basis for these forecasts. For industrial minerals the customer specification, testing and acceptance requirements prior to a supply contract. 	Detailed economic studies of the gold market and future price estimates are considered by Westgold and applied in the estimation of revenue, cut-off grade analysis and future mine planning decisions. There remains strong demand and no apparent risk to the long term demand for the gold.
Economic	 The inputs to the economic analysis to produce the net present value (NPV) in the study, the source and confidence of these economic inputs including estimated inflation, discount rate, etc. NPV ranges and sensitivity to variations in the significant assumptions and inputs. 	 HGO The Higginsville NPV assumes a 10% discount rate with no inflation. Mining costs derived from contract rates, Paste Plant costs as per cubes required at a historical A\$/m3, G&A costs on a cost per tonne basis and processing cost based on actual cost profiles. CMGP For the CMGP, an 8% real discount rate is applied to NPV analysis. Sensitivity analysis of key financial and physical parameters is applied to future development projects. FGP A straight undiscounted Cash Flow Model has been used to analyse the Fortnum Gold Mine. The 5 years term does not warrant extensive Discount / Inflationary modelling.
Social	The status of agreements with key stakeholders and matters leading to social licence to operate. .	 HGO HGO is fully permitted and a major contributor to the local and regional economy. It has no external pressures that impact its operation or which could potentially jeopardise its continuous operation. As new open pits or underground operations develop the site will require separate environmental approvals from the different regulating bodies.
	•	CMGP The CMGP is progressing through environmental and other regulatory permitting. FGP No negative social impacts noted. Local stakeholders have been consulted regarding WGX plan for the Fortnum Gold Mine. Westgold continues to work with local governments, business owners and residence around the Fortnum Gold Mine.

Criteria	JORC Code Explanation	Commentary
Other	 To the extent relevant, the impact of the following on the project and/or on the estimation and classification of the Ore Reserves: Any identified material naturally occurring risks. The status of material legal agreements and marketing arrangements. The status of governmental agreements and approvals critical to the viability of the project, such as mineral tenement status, and government and statutory approvals. There must be reasonable grounds to expect that all necessary Government approvals will be received within the timeframes anticipated in the Pre-Feasibility or Feasibility study. Highlight and discuss the materiality of any unresolved matter that is dependent on a third party on which extraction of the reserve is contingent. 	 HGO is an active mining project. CMGP is an active mining project. FGP is a development project.
Classification	 The basis for the classification of the Ore Reserves into varying confidence categories. Whether the result appropriately reflects the Competent Person's view of the deposit. The proportion of Probable Ore Reserves that have been derived from Measured Mineral Resources (if any). 	 The basis for classification of the resource into different categories is made on a subjective basis. Measured Resources have a high level of confidence and are generally defined in three dimensions and have been accurately defined or capitally and normally developed. Indicated resources have a slightly lower level of confidence but contain substantial drilling and are in most instances capitally developed or well defined from a mining perspective. Inferred resources always contain significant geological evidence of existence and are drilled, but not to the same density. There is no classification of any resource that isn't drilled or defined by substantial physical sampling works. Some Measured Resources have been classified as Proven and some are defined as Probable Reserves based on internal judgements. The result appropriately reflects the Competent Person's view of the deposit.
Audits or reviews	• The results of any audits or reviews of Ore Reserve estimates.	• Site generated reserves and the parent data and economic evaluation data is routinely reviewed by the Westgold Corporate technical team.

Criteria	JORC Code Explanation	Commentary
Discussion of relative accuracy/ confidence	 Where appropriate a statement of the relative accuracy and confidence level in the Ore Reserve estimate using an approach or procedure deemed appropriate by the Competent Person. For example, the application of statistical or geostatistical procedures to quantify the relative accuracy of the reserve within stated confidence limits, or, if such an approach is not deemed appropriate, a qualitative discussion of the factors which could affect the relative accuracy and confidence of the estimate. The statement should specify whether it relates to global or local estimates, and, if local, state the relevant tonnages, which should be relevant to technical and economic evaluation. Documentation should include assumptions made and the procedures used. Accuracy and confidence discussions should extend to specific discussions of any applied Modifying Factors that may have a material impact on Ore Reserve viability, or for which there are remaining areas of uncertainty at the current study stage. It is recognised that this may not be possible or appropriate in all circumstances. These statements of relative accuracy and confidence of the estimate should be compared with production data, where available. 	 Indent reserves are reflective of current operating processes and mine plaining processes. And currently reported reserve calculations are considered representative on a local scale. Regular mine reconciliations occur to validate and test the accuracy of the estimates at Trident. A comprehensive production history confirms the validity of the Trident reserve. Reserve calculations for open pits are cognisant of the historical geological, geotechnical and mining data. Confidence in the Reserve is further achieved with the validation of historical production data and observation of structural orientations on the existing pit walls. CMGP The ore reserve has been completed to a DFS standard and benchmarked against local site historical production and experience, hence confidence in the estimates is high. FGP